




- 1 An Armature of Grand Valleys
- A unique & prominent feature
- The area's primary **natural asset**
- Development has historically occurred along the ridges
- This distinction is the **essence** of Kleinberg-Nashville and a big part of it's great **appeal**
- How do we ensure the **protection** of the valleys and ensure that they remain a **prominent visual** and **physical** feature of the area?

Valley Form







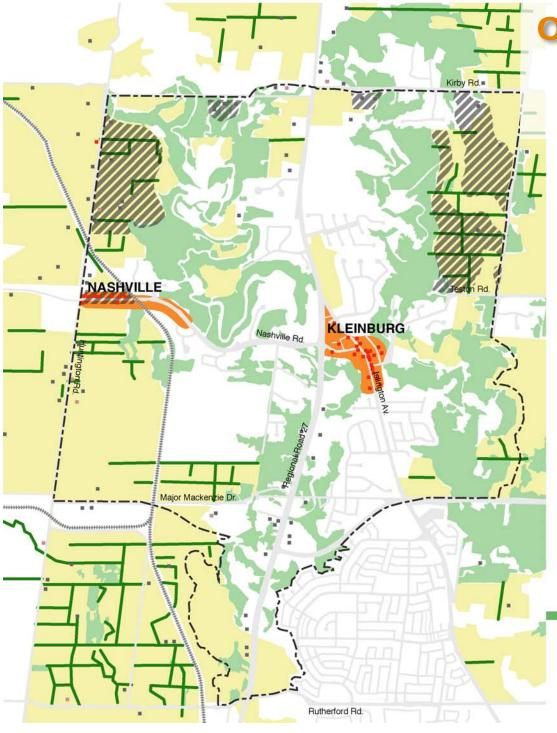




Secondary Plan Area







2 A Tapestry of Rich Heritage & Cultural Landscapes

- To this day the context retains its largely **rural character**
- Area's **charm** and **attraction** can be found in existing:
 - Villages & Hamlets
 - Homesteads & Farmsteads
 - Hedgerows & Farm Fields
- How can these features find their way into new developments to lend to their **distinction** and 'sense of place'?

Historic Settlement Patterns

Historic Settlements
Fields
Significant Forests

Significant Forests
Hedgerows

Rural Structures

Heritage Listed

Heritage Designated

Study Areas

-- - Secondary Plan Area

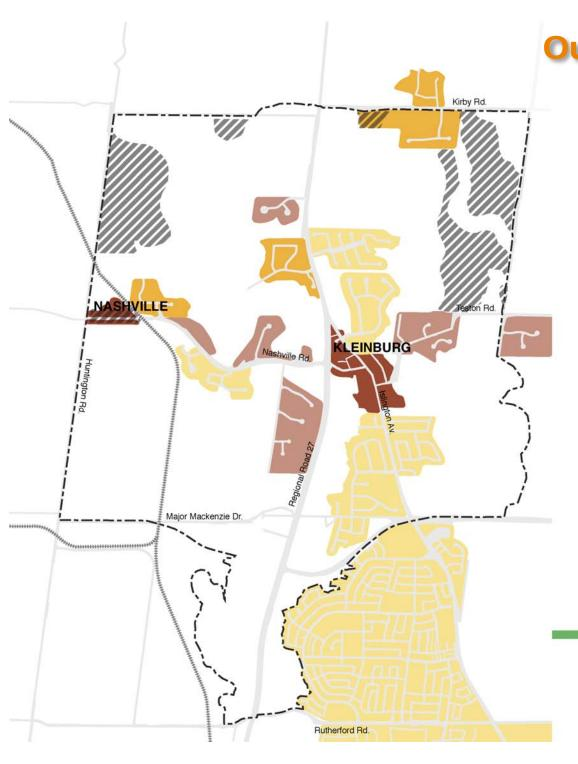












Our Initial Observations 3 Four Urban Textures

- Four distinct built characteristics:
 - Villages & Hamlets
 - Suburban Residential
 - Traditional Residential Estates
 - Contemporary Residential Estates
- Each differs in the quality of streetscapes, street and block layout, and building typologies
- What can we learn from these varying approaches to ensure the **best qualities** for **future** developments?

Development Character

Villages and Hamlets Traditional Residential Suburban Residential

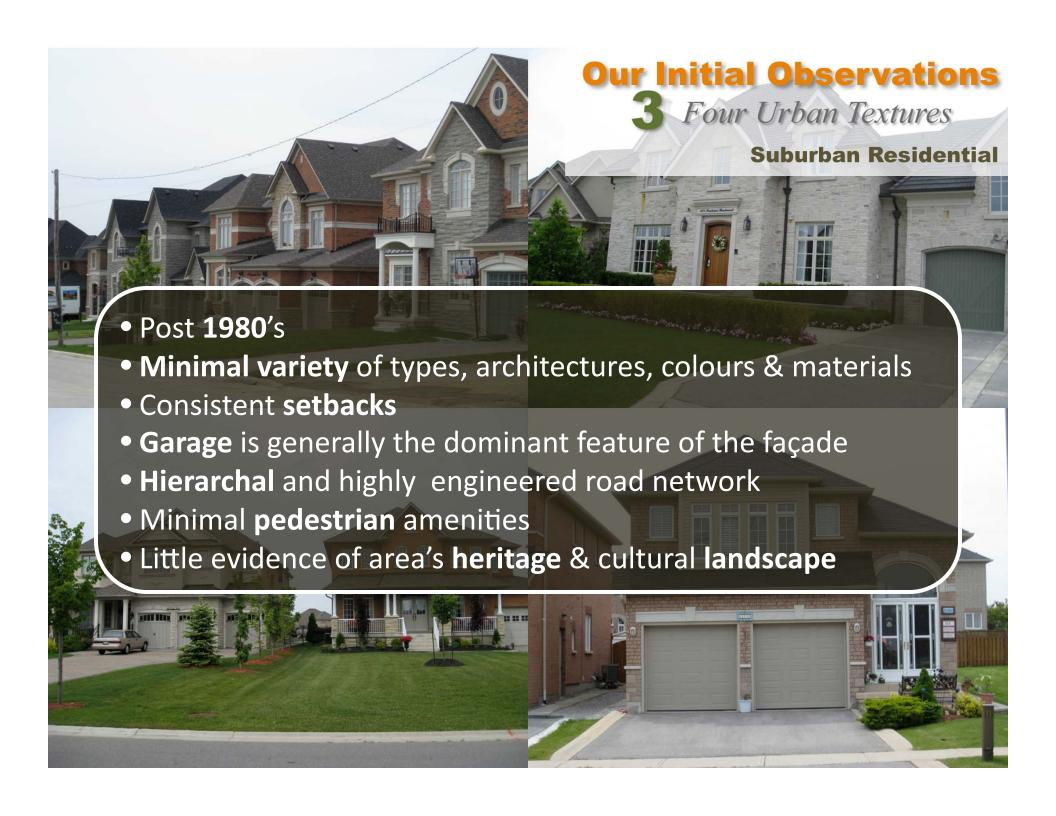
Estates

Contemporary Residential Estates

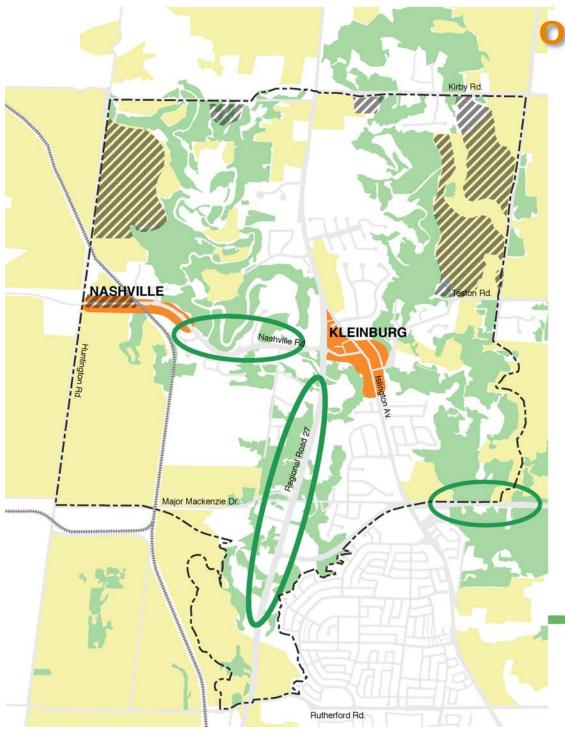
Study Areas Secondary Plan Area













4 Green & Rural Gateways

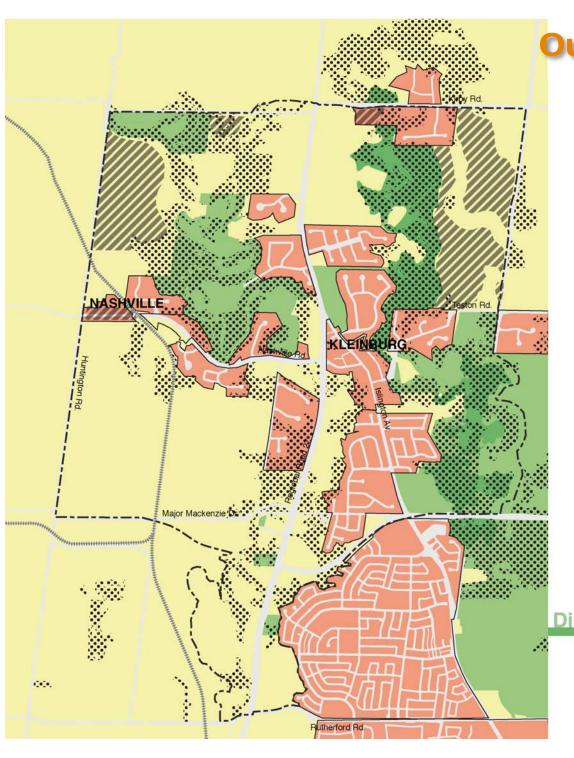
- A sense of **leaving the city** and entering into the countryside
- Visible **transition** between the **'urban'** edge and the **greenbelt**
- Defined by rolling **hills**, **woodlots** & open **fields**
- How do we ensure that this defining quality is **retained**?

Green Gateways









Our Initial Observations

5 Community Cohesion

- Development traditionally expanded from and was integrated with the heritage cores
- It has since occurred in a **fragmented** and **piecemeal** pattern
- Limits **social interaction** and increases **car dependency**
- How do we ensure **connectivity** between developments and between developments?

Discrete Development and Fragmentation

Urban Areas
Rural Areas

Significant Forests

TRCA ESAs

Study Areas

Conservation Areas

— - – Secondary Plan Area



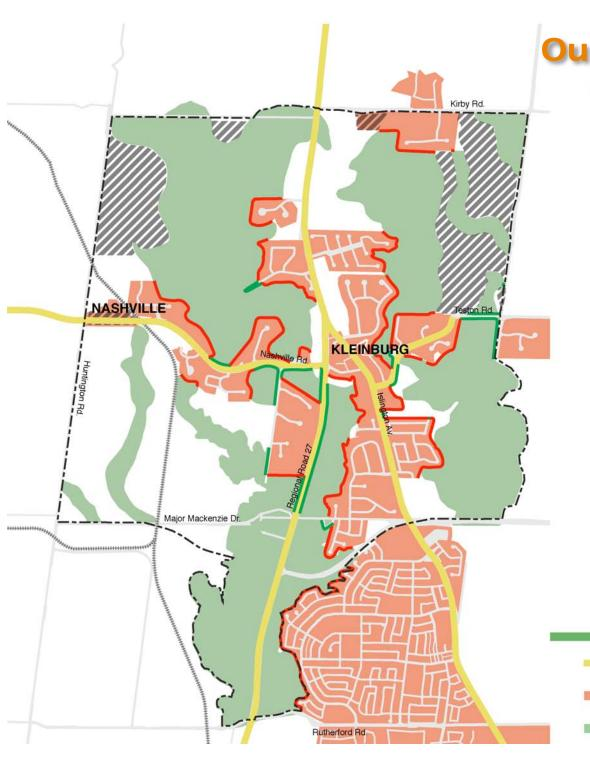


- 6 The Challenge of Boundary, Valley & Urban Interfaces
- Focus areas abut the secondary plan boundaries – what happens on the other side?
- Focus areas abut **valley lands** how will these edges be defined?
- Some focus areas abut existing urban areas – how will they integrate and connect?

Context and Interface







6 Experiencing the Setting

- The distinct natural & cultural setting is primarily **experienced along the major routes** through the area
- **Rear lotting** results in a **fraction** of residents that **benefit** from the proximity of these resources
- How can we maximize visual and physical connections to the setting for the greatest number of residents?

Views and Vistas

Scenic Roads
Public Valley Interfaces
Private Valley Interfaces
Study Areas
Valley Lands
Secondary Plan Area

