

DRAFT

Vaughan Metropolitan Centre Streetscape and Open Space Plan





DRAFT

Vaughan Metropolitan Centre Streetscape and Open Space Plan









Acknowledgements

The Streetscape and Open Space Plan for the Vaughan Metropolitan Centre (VMC) is the product of collaborative input from the City of Vaughan, land owners, and key stakeholders including the Region of York, vivaNext, Toronto Transit Commission, and the Toronto and Region Conservation Authority. Thank you to those who made an effort to participate in the design and consultation process to help shape the Plan's ideas, guidelines, and recommendations. The result is intended to be a practical Streetscape and Open Space Plan to guide future development in the Vaughan Metropolitan Centre.

Consultants

EDA Collaborative Inc. commenced this study in January 2012. This document provides a landscape concept, streetscape and open space guidelines, and public realm implementation strategies. EDA provided overall project management, stakeholder consultation, and streetscape and open space design components.

Giannone Petricone Associates Inc. Architects provided architectural expertise for this study, with particular attention to the public-private interface.

Brad Golden + Co. provided a public art strategy for the integration of public art into the streetscape, parks and open space framework.

GENIVAR Ontario Inc. provided active transportation and traffic engineering assessment.

Water's Edge Solutions Inc. identified opportunities for sustainable water management in the public realm.

City of Vaughan

OFFICE OF THE CITY MANAGER

Tim Simmonds, Executive Director

PLANNING

John Mackenzie, Commissioner of Planning

Development Planning

Grant Uyeyama, Director of Development Planning Rob Bayley, Manager of Urban Design Sandra Cappuccitti, Urban Designer Stephen Lue, Development Planner Amy Roots, VMC Project Manager Moira Wilson, Urban Designer, VMC Streetscape + Open Space Plan Project Manager

Policy Planning

Anna Sicilia, Senior Policy Planner

Parks Development

Jamie Bronsema, Director of Parks Development Martin Tavares, Construction Coordinator, Parks Development

FINANCE

John Henry, Commissioner of Finance and City Treasurer

Development Finance & Investments

Lloyd Noronha, Director of Development Finance & Investments

Budgeting and Financial Planning

Howard Balter, Manager of Program Costing & Special Projects, Acting Manager of Operating Budget Jackie Macchiusi, Manager, Capital and Reserves Planning Brianne Clace, Special Projects Analyst

ENGINEERING AND PUBLIC WORKS

Paul Jankowski, Commissioner of Engineering and Public Works

Development Transportation

Andrew Pearce, Director of Development / Transportation Engineering

Michael Frieri, Manager of Planning and Studies Selma Hubjer, Manager, Transportation Engineering Geoffrey Haines, Sustainable Transportation Specialist Danny Woo, Senior Engineering Assistant

Engineering Services

Jack Graziosi, Director of Engineering Services Paolo Masaro, Manager (Acting), Design Services Vince Mussachio, Manager, Capital Planning and Infrastructure Frank Facchini, Project Manager

Public Works

Brian Anthony, Director of Public Works Jeff Johnston, Manager of Roads Maintenance

Parks Operations and Forestry

Jeffery Silcox-Childs, Manager of Parks Services Jason Inwood, Manager of Parks Operations Joerg Hettmann, Forestry Supervisor

STRATEGIC AND CORPORATE SERVICES

Joseph Pittari, Commissioner of Strategic and Corporate Services

Environmental Sustainability

Chris Wolnik, Manager, Environmental Sustainability Tracy Wright, Sustainability Coordinator

Participating Stakeholders

LANDOWNERS

Cortel Group Liberty Development Northern Transformer Omega Development Royal Overhead Doors Smart Centres TACC Construction Ltd. Versa Construction Zzen Group

AGENCIES

The Province of Ontario Ministry of Transportation
The Province of Ontario Ministry of Infrastructure
Power Stream
The Regional Municipality of York
vivaNext
York Region Transit
Toronto Transit Commission
Toronto and Region Conservation Authority

Table of Contents

VOLUME 1:



1.0 Framework page 3



2.0 Context + Structure page 17

VOLUME 2:



3.0 Concept page 41



4.0 Parks + Open Space page **57**



5.0 Streetscapes page **101**



6.0 Design Guidelines page 165



7.0 Implementation + Phasing page 213



Appendix page 233

VOLUME 1:

VOLUME 2:

1.0	riamework	3	5.0	Concept	41
1.1	Purpose of the Plan	5	3.1	Landscape Concept	43
1.2	Inspiration	6		The Blue Network	44
1.3	Vision + Principles	8		The Green Network	48
	Vision Statement	9		Urban Connections	48
1.4	Goals + Objectives	10	3.2	Placemaking	50
1.5	Design Process + Consultation	12		Landscape Archetypes	50
	Visioning Session	13		Food Network	51
	Design Charette	14		Sustainable Urbanism	52
	Stakeholder Meeting	15	3.3	Structuring Landscape Elements	54
2.0	6 1 1 5	47	4.0	Parks + Open Space	57
2.0	Context + Structure	17		· · ·	
2.1	Policy Context	19	4.1	Vision	59
2.2	Existing Conditions	27	4.2	Landscape Strategies Classifications	64
	Surrounding Land Use	28	4.3	Urban Parks	82
	Existing Site Conditions	28			83 90
	Comparative Scale	29		Neighbourhood Parks	90
2.3	Land Ownership	30		Public Squares Black Creek	91
2.4	Natural Heritage Context	32		Environmental Open Space	95
	Vegetation Communities	32	4.4	Public / Private Network	96
	Fauna	32	4.4	Design Guidelines	98
	Climate	34	4.5	Parks - General Guidelines	98
	Microclimate	34		Parks - Furnishings and Materials	99
	Air Quality	35		Parks - Furnishings and Materials	99
	Topography	35			
	Black Creek	35			404
	Depth to Groundwater	36	5.0	Streetscapes	101
	Depth to Bedrock	36	5.1	Vision	103
	Soils	36	5.2	VMC Relationship to City-Wide	
2.5	Cultural Heritage Context	37		Strategy	106
				Streetscape Structuring Elements	106
			5.3	Circulation Network	108
			5.4	Streetscape Types	116
				Mixed Use Commercial	117
				Transit Intensification Corridor	117
				Technology / Office	118
				Neighbourhood	118
				VMC Streetscape Types Summary Matrix	119

5.5	Road Classification Landscape Treatments Major Arterial Minor Arterial Major Collector Special Collector Minor Collector Local Streets Mews	120 122 125 126 128 130 132 134	7.0 I 7.1	mplementation + Phasing Implementation Strategy Public Private Partnerships Public Ownership City - Region Partnerships Creating Connectivity Design Competitions Development Information Centre	213 215 216 216 218 220 221 222
5.6	Intersections Gateway Intersections Major Intersections Minor Intersections	136 137 138 139	7.2	Temporary Installations Construction Management Site Protection and Rehabilitation Utility Coordination Phasing	223 224 225 226 227
5.7	Public - Private Interface	140	7.2	Phasing Approach	227
5.8 5.9	Lighting Strategy Design Palette	142 147		Proposed Phasing	228
3.9	Furnishing and Lighting Design Palette	147	7.3	Operations + Maintenance	230
	Planting and Paving Design Palette	149		As-Built Drawings Maintenance Plans	230 230
5.10	Highway 7 Streetscape Design	150		Tree and Planting Maintenance	230
	Concept: A Green Street Design Opportunities	150 151		Streetscape Maintenance	231
			App	endix	233
6.0 6.1	Design Guidelines Public Realm Design Components Furnishings	165 167 169	Α	Region of York Top Performing Street Tree Species	235
	Planting Surface Treatments Lighting	176 186 188	В	Region of York Notable Street Tree Species for Select Planting Sites	237
6.2	Wayfinding + Community Identifiers Public Art	190 194	С	City of Vaughan Street Tree List	241
0.2	Public Art Publicly Accessible Private Spaces Public Spaces	194 194 195	D	VMC Planting Palette	251
6.3	Water Low Impact Development (LID)	198 198			
6.4 6.5	Community Gardens Utilities	208 210			



Volume 1 Background

1.0 Framework

- 1.1 Purpose of the Plan
- 1.2 Inspiration
- 1.3 Vision + Principles
- 1.4 Goals + Objectives
- 1.5 Design Process + Consultation

1.1 Purpose of the Plan

The Vaughan Metropolitan Centre Streetscape and Open Space Plan provides a comprehensive landscape framework and design guidelines for the implementation of public realm spaces that are closely integrated with privately developed spaces within the Vaughan Metropolitan Centre (VMC). The Plan envisions a vibrant and seamlessly connected system of high quality, publicly-accessible pedestrian circulation, social and recreational spaces.

Consistent with and building upon the VMC Secondary Plan, it is envisioned that this new Regional Urban Centre will evolve incrementally over time. The Plan seeks to leverage the significant public sector transportation and infrastructure investments, as well as future private development, to create an integrated system of streetscapes, parks, and open spaces.

This initiative recognizes that streets, parks and open spaces will, to a great extent, define the character and identity of the VMC and are the common ground where people travel, meet and do business on a daily basis. The plan will be used as a user-friendly manual to build a public realm that is comprised of great public spaces

and a sustainable transportation network and to successfully coordinate private development and transit initiatives with the public realm network.

Critical to its success, the plan relies upon an implementation strategy that is mutually supportive and demonstrates a close spirit of partnership and design coordination between the public sector and private sector partners. Through this partnership, the VMC has the potential to create a highly successful urban center that will mature to become a vibrant "people place" within the City of Vaughan.

Overall, the VMC Streetscape and Open Space Plan will provide design guidance to city staff, design professionals, and private developers for the improvement and development of streets and open spaces throughout the VMC. It is intended to serve as a comprehensive resource for promoting higher quality street and open space designs and more efficient project implementation by streamlining the design and review processes. This Plan is further informed by the City-wide Streetscape Implementation Manual which should be consulted for additional details relating to streetscapes.



1.2 Inspiration

The City of Vaughan is located at the transect between rural and urban. The Landscape Concept for the Vaughan Metropolitan Centre reflects the best qualities of both lifestyles – a forward-looking and holistic urbanism that is connected to community, family, active living, culture, local food networks, and urban nature.

Within the VMC, a network of public and publicly accessible outdoor spaces will gradually evolve as the downtown develops to offer a variety of spaces for socializing, entertainment, quiet refuge, children's play, physical exercise, entrepreneurship, culture, food growing, markets, meeting points, dining and shopping.

The streetscape and open space plan for the VMC takes inspiration from famous cities with great public realms, such as Chicago, New York and London, as well as from smaller scale communities, such as Reston, Virginia and the new West Donlands Community in Toronto. What makes great cities successful and memorable? Is it the buildings, the streets, people, squares and parks? It is all of these things combined.

A city is an organic and constantly evolving amalgam of public and private endeavours. A successful public realm requires the support of private development and vice versa – they are mutually supportive and integral to creating that "living thing" as a "united and continuous whole".

A high performance green framework of public infrastructure acts as an armature for the buildings, systems, creative endeavours and social networks that form a city. The green framework ties individual development projects together to ultimately create a sum greater than its parts. This idea is the foundation for the vision of "The City in a Garden" adopted by the City of Chicago in 1837 as a model for the development of their park system.

Figure 1. 1: Rural Urban Transect



1.3 Vision + Principles

Establishing a widely-supported and clear vision for the public realm from the outset is a critical requirement for its successful development. The VMC Secondary Plan provides a plan for a strong, connected parks and open space system linked together with a fine-grained street and mews network. Parks are not left over spaces, but rather a vital part of the framework of public infrastructure that will knit the VMC community together.

Vision

"The City of Vaughan plans to create a downtown — an intense, dynamic community that in time will become the heart of the city, economically, culturally and physically."

(2.0 VMC Secondary Plan)

Principles

Green Beautiful Transit-Oriented Walkable Accessible Vibrant Diverse

Vision Statement

The Streetscape and Open Space Plan for the Vaughan Metropolitan Centre will result in the creation of a public realm framework that is distinctly urban and vibrant; green and sustainable; and that achieves a mutually supportive relationship between the public and private realms.

Urban + Vibrant

Public realm spaces - streets, parks, and open spaces - will distinguish the VMC through a contemporary expression of bold and high quality design.

Green + Sustainable

Public realm spaces will showcase sustainable design innovation and green infrastructure that includes the natural environment, social environment, and economic environment.

Mutually Supportive Implementation

The implementation strategy focuses on achieving the long term design intent for the streetscapes, parks, and open spaces through a consistent, cooperative, and seamless blend of public and private investment.







1.4 Goals + Objectives





Goal #1: Create a Unique Identity for the VMC

Objectives:

- 1. Build on the local natural and human history
- 2. Create destination places and character defining spaces
- 3. Develop distinct neighbourhoods
- 4. Establish strong gateways





Goal #2: Develop a Strong Public Realm Framework and Green Infrastructure System

Objectives:

- 1. Develop a streetscape hierarchy
- 2. Ensure parks and open spaces are place-makers
- 3. Define a new urban park classification
- 4. Apply Low Impact Design measures and sustainable Storm Water Management





Goal #3: Develop a Connected Urban Centre

Objectives:

- 1. Ensure connected and accessible spaces
- 2. Develop an integrated way-finding system
- 3. Integrate transit infrastructure and active transportation facilities
- 4. Create strong street interfaces





Goal #4: Promote High Quality Design

Objectives:

- 1. Express a sophisticated quality of design
- 2. Utilize high quality materials
- 3. Include unique and distinctive site furnishings
- 4. Develop an urban tree planting palette
- 5. Encourage and incorporate public art installations





Goal #5: Develop a Healthy and Safe Community

Objectives:

- 1. Design safe and secure public spaces
- 2. Create comfortable and engaging spaces
- 3. Ensure effective and efficient lighting
- 4. Promote unique community programs and events

1.5 Design Process + Consultation

The concept design and following work was developed based on a three-part consultation program that included the following events:

- Visioning Session (April 16, 2012)
- Design Charrette (August 21, 2012)
- Review by the City of Vaughan Design Review Panel (January 31, 2013)
- Presentation to the Vaughan Metropolitan Centre Sub-Committee of Council (February 14, 2013)
- Stakeholder Meeting (March 4, 2013)
- A series of consultations with the City of Vaughan, York Region, vivaNext, Toronto Region and Conservation Authority, and other stakeholders throughout the design process

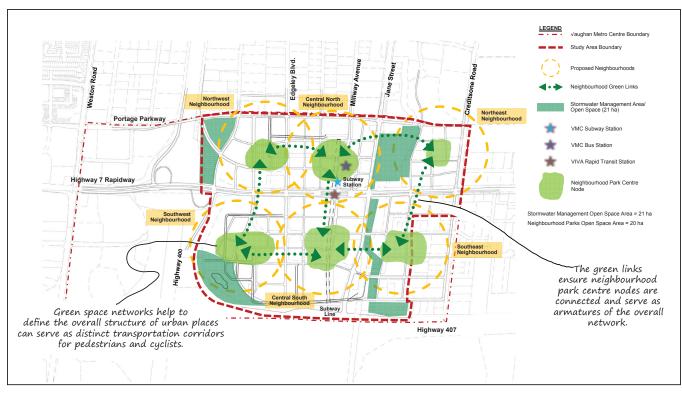


Figure 1. 2: Design Structure - Green Links System

Visioning Session

In the Visioning Session, the design team focused on the overall vision and identity for the Vaughan Metropolitan Centre's public realm. The following key themes emerged:

Identity + Design

- Well-designed streets, parks, and open spaces make a place "memorable". Spaces define the character of a place.
- Design public realm spaces to contribute to the social life and culture of the city.
- Use landscape themes rooted in the natural history of the area to support the evolution of an identity that is unique, meaningful and authentic.

Spatial

- The public realm system can connect people and places together - emotionally and physically.
- A strong landscape framework creates an armature for future development and allows for the evolution of the downtown over generations.
- A hierarchical series of spaces allows for a variety of urban experiences (scales, functions, and significance).
- Use public spaces to help create "complete neighbourhoods" with a strong social fabric.
- Strategically integrate the public realm with development to create, "The whole greater than the sum of its parts" (Aristotle).

Economic

- A "green downtown" will support healthy urban living and help to attract talent, investment, and visitors.
- The public realm network needs to promote adjacent uses and programs (transit hub, commercial, retail, recreation and culture).
- The public realm needs to be designed to leverage and showcase programming and events.

Social

- Celebrate the seasons!
- Design a public realm that is also comfortable for children and the elderly.
- Healthy community.
- Provide social spaces.

Environmental

- "Green living theme" Infuse every space, action, and detail with environmentally effective and forward-looking solutions.
- Water is an important feature of the VMC showcase and celebrate water in the public realm with creative and innovative water management.

Design Charrette

In a full-day design charrette, the team exchanged ideas and developed preliminary landscape concepts for the Vaughan Metropolitan Centre's streetscapes, parks, and open spaces.

Key Outcomes

- Black Creek is the feature landscape element in the new downtown.
- Create a coordinated system of finer-grain pedestrian linkages by connecting the public realm network with publicly-accessible private spaces to promote walking, cycling, and placemaking.
- Unique central green spaces to define each of the four distinct neighbourhoods within the VMC.
- Create destinations/ nodes within each of the four neighbourhoods to draw people throughout VMC.
- The "gateway" open space lands at the highway edges developed as "environmental features" that are distinctive and large scale – potentially including art or lighting installations.
- Pedestrian and cycling infrastructure should include bold moves – equal with the largescale transportation infrastructure – such as pedestrian bridges, double rows of large-scale street trees etc.
- Focus on human comfort (microclimates, mitigation of traffic noise, speed, and pollution).
- The natural and cultural heritage (orchards, meadows, creek etc.) are opportunities to create District identities with timeless landscape themes.



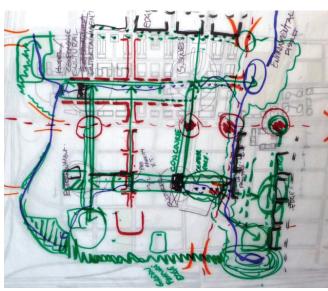


Figure 1.3: Design Charrette Outcomes

Stakeholder Meeting

On March 4, 2013, the Landscape Concept was presented to VMC Stakeholders for feedback and the generation of additional ideas. The following is a summary of the discussion.

"What aspects of the concept do you support, and what aspects would you like to see incorporated that may be missing?"

- Would like to see a big vision for the VMC that looks to the future – a concept that creates a special identity for the VMC that will differentiate it as a place.
- The Plan should identify the major landscape elements needed to make it such a place.
- Would like to see iconic landscape elements, such as an "iconic fountain or sculpture in the piazza".
- Would like to see a strong lighting concept and strategy which will support summer and winter activity.
- The Edgeley stormwater management pond / land parcel at the north-east corner of Highway 7 and Jane Street is owned by the City. This creates a chance to create an urban park, like Central Park, that could be implemented in the short term. This park could have a regional draw and be a focal point.
- The integration of green spaces and pedestrian connectivity is important.
- Clarity on what is meant by a blue street or a green street, what are associated guidelines for implementation.
- Bicycle considerations are needed for the VMC and should be detailed in this plan.
- Provide clarity on the design component matrix and how it is implemented to coordinate the incremental build out of the public realm network.
- Highway 7 and Jane Street is a very important intersection, a gateway, which creates identity for the VMC. See it as both natural and urban. What is going to make this place so different, with a special identity – highlighting urban water is an opportunity.

 Lack of community linkages to connect the east and west sides of Jane Street – in terms of uses, programming, walking, bike trails etc. Need to create an interesting place where people can cross. In the immediate term envision grade level linkages, but in the longer term can envision elevated linkages across Jane Street.

"What qualities of a great downtown do you think should be included in the VMC?"

- Squares are places for people to congregate food, gathering, hosting special events etc. They should be strategically located throughout the downtown to minimize walking distances between them. The Plan should highlight potential opportunities where these places should occur.
- The exact locations of public squares should be determined as the downtown develops (organically), so that they are at locations that make sense with the context and where people will naturally gravitate towards. The VMC Streetscape and Open Space Plan should include guidelines to identify what will make these squares work as successful places.
- Great downtowns are multi-layered and have a fine grain – how do we get to the right scale?

2.0 Context + Structure

- 2.1 Policy Context
- 2.2 Existing Conditions
- 2.3 Land Ownership
- 2.4 Natural Heritage Context
- 2.5 Cultural Heritage Context

2.1 Policy Context

Healthy, active communities should be promoted by: Planning public streets, spaces and facilities to be safe, meet the needs of pedestrians, foster social interaction and facilitate active transportation and community connectivity.

(PPS Policy 1.5.1.a)

This section outlines the necessary background information that provides a solid foundation upon which to develop the Streetscape and Open Space Plan for the Vaughan Metropolitan Centre.

Places to Grow

The Growth Plan for the Greater Golden Horseshoe (Places to Grow), enacted in 2006, is a Provincial plan that directs how long-term growth and development should be managed in the Greater Golden Horseshoe. The Vaughan Metropolitan Centre is identified as an Urban Growth Centre, a strategic focal point for growth and intensification. The Province supports prosperity and appropriate growth by providing a number of benefits and incentives to encourage developers and investors to make location decisions that support the growth plan.

The Big Move

Metrolinx's Regional Transportation Plan, The Big Move (2008), outlines a 25 year plan for the Region's Rapid Transit and Highway network. Top transit priorities outlined in The Big Move include the VivaNext Highway 7 rapid transitway through York Region and the Spadina Subway extension to the Vaughan Metropolitan Centre.

Combined, the transit initiatives create an "Anchor Mobility Hub" centered at Highway 7 and Millway Avenue and set the stage for building a transitoriented downtown.

As defined in the Regional Transportation Plan for the Greater Toronto Hamilton Area (GTHA), a mobility hub consists of major transit stations with surrounding areas that have high development potential and the potential to become vibrant urban destinations where all modes of transportation seamlessly come together to support an intense concentration of employment, living, shopping and recreation.

Anchor Mobility Hubs are envisaged as the "anchors" of a successful regional transportation network.

Mobility Hub Guidelines

Metrolinx recently developed Mobility Hub Guidelines (2011) to guide the planning and development at mobility hubs throughout the GTHA. The guidelines focus on elements that contribute to the development of successful mobility hubs, including transit station design, station access, land use, and urban design surrounding rapid transit stations. The guidelines also address funding and implementation. The Streetscape and Open Space Plan for the VMC incorporates these guidelines where applicable to contribute to a cohesive and accessible public realm.

Region of York Official Plan

The Region of York Official Plan (December 2009), calls for the creation of a system of Regional Centres strategically located in Markham, Newmarket, Richmond Hill and Vaughan. Regional Centres will be linked by rapid transit along the Yonge Street and Highway 7 Regional Corridors. The Vaughan Metropolitan Centre is one of the four designated Regional Centres.

In the Official Plan, "Regional Centres are planned as the most important and intense concentration of development within the Region. They are vibrant urban places for living, working, shopping, entertainment, cultural identity and human services."

Key Transit Initiatives in VMC

- vivaNext Highway 7 Rapidway includes three stations located within the Vaughan Metropolitan Centre. Dedicated centre lanes for transit vehicles create rapid transit connections between Markham and Vaughan.
- Toronto Transit Commission Toronto-York Spadina Subway Line Extension includes a new subway station located in the Vaughan Metropolitan Centre at the corner of Highway 7 and Millway Avenue. The subway connects Vaughan to downtown Toronto.
- York Region Rapid Transit Bus Terminal will be located on Millway Avenue north of Highway 7 with an underground link to the new subway station.

To require high-quality urban design and pedestrian-friendly communities that provide safety, comfort and mobility so that residents can walk to meet their daily needs.

(The Regional Official Plan, Section 3.1 Human Health and Well-Being)

Region of York Pedestrian and Cycling Master Plan

"The York Region Pedestrian and Cycling Master Plan (PCMP) is intended to guide the Regional Municipality of York as it works with local municipalities over the next 25 years and beyond to implement a comprehensive pedestrian system and on and off road region-wide cycling network. The PCMP also includes a set of supporting policies and programs to promote walking and cycling in the Region.

The PCMP is founded on extensive consultation with the Region's partners and stakeholders, including staff at the Regional and local municipal levels, and the general public. The purpose of the PCMP is to build upon the existing network of on and off-road pedestrian and cycling facilities as well as supporting programs in York Region. This will help to improve walking and cycling conditions and encourage more people to walk and cycle more often."

York Region Pedestrian & Cycling Master Plan Study, April 2008, Version 1.4

Region of York Great Streets: A Context Sensitive Approach

"York Region's draft Context Sensitive Solutions (CSS) design guidelines recognize that street design should be sensitive to surrounding land uses and community needs. Instead of a "one size fits all" approach to classifying and designing Regional streets, the guidelines introduce six street typologies and offer design solutions that are catered to each street type.

Context Sensitive Solutions will help planners and transportation engineers tailor the design of Regional streets."

Designing Great Streets: A Context Sensitive Solutions Approach, 2013 Great cities can all boast of a vibrant public realm. Vaughan is committed to building a truly remarkable public realm throughout the City.

(City of Vaughan Official Plan, Elements of a Great City 9.1.1)

City of Vaughan Official Plan

The City of Vaughan Official Plan was approved in September 2010. The Urban Structure within the Plan, including a hierarchy of Intensification Areas, provides a comprehensive framework for guiding growth in Vaughan.

(2.2.5 Intensification Areas)

The Vaughan Metropolitan Centre will become the City's downtown. It will be a place of regional importance centered on the planned subway station at Highway 7 and Millway Avenue. The Vaughan Metropolitan Centre is a strategic location for the concentration of the highest densities and widest mix of uses in the City, allowing it to become a multi-faced and dynamic place to live, work, shop and play, attracting activity throughout the day.

Because of its significant size, the Vaughan Metropolitan Centre will be comprised of distinct development precincts including residential neighbourhoods, office districts, employment areas and mixed-use areas, all linked by a robust system of parks, public squares and open spaces and a fine-grain grid pattern of streets.

Official Plan Key Goals

- Strong and Diverse Communities
- Robust and Prominent Countryside
- Diverse Economy
- Vibrant and Thriving Downtown
- Moving Around without a Car
- Design Excellence and Memorable Places
- Green and Sustainable City
- Directing Growth to Appropriate Locations

VMC Secondary Plan

The goal of the Secondary Plan for the Vaughan Metropolitan Centre (2013) is to create a vibrant and sustainable downtown that serves all Vaughan citizens. The Vaughan Metropolitan Centre will provide the opportunities for higher density, mixed use development supported by sustainable infrastructure for residential, office, retail and commercial space, urban parks, cultural and recreational amenities.

The VMC is **ONE** of 4 designated regional centres

The Secondary Plan for the Vaughan Metropolitan Centre includes the following objectives that specifically relate to the VMC Streetscape and Open Space Plan:

- Establish a distinct downtown for Vaughan by 2031 containing a mix of uses, civic attractions and a critical mass of people.
- Optimize existing and planned investments in rapid transit.
- Develop a generous and remarkable open space system.
- Make natural features and functions a prominent part of development.
- Ensure development incorporates green infrastructure and green building technologies.
- Establish a hierarchical, fine-grain grid network of streets and pathways linked rationally to the larger road system.
- Ensure all development exhibits a high quality of urbanity, materials and design.

The opportunity exists to capitalize on the upcoming construction of the public realm, infrastructure, and private development to create a socially, environmentally and economically sustainable urban framework.

The Streetscape and Open Space Plan for VMC will build upon the policies, streetscape network, and parks and open space network established by the Secondary Plan.

VMC Transportation Master Plan

The VMC Transportation Master Plan was approved in 2012. The Streetscape and Open Space Master Plan for the VMC will accommodate the outlined road and transit improvements in the VMC Transportation Master Plan (Portage Parkway Crossing of Highway 400, The Spadina Subway Extension, VivaNext Highway 7 Bus Rapid Transit), ensure "connectedness", and recognize that alternative road improvements have been identified (i.e. the Millway Avenue Realignment and Southerly Extension and the extension of Colossus Drive across Highway 400).

City of Vaughan Active Together Master Plan

The Active Together Master Plan, updated in 2013, provides recommendations for the amount and size of active and passive parkland, multi-use community centres, waterplay, outdoor courts, outdoor skating rinks, and other facilities to be located within the Vaughan Metropolitan Centre.

The Vaughan Metropolitan Centre is planned to become a dense urban centre, thereby requiring a new approach to the provision of urban parks, open space, and recreational facilities.

City of Vaughan Pedestrian and Cycling Master Plan

Prepared in 2007, the Pedestrian and Bicycle Master Plan guides improvements to existing and proposed pedestrian and cycling infrastructure in order to create a friendlier environment to navigate the City by means other than the automobile. This plan recognizes that improvements to urban design and streetscaping are critical to create pedestrian-oriented environments in Vaughan.

A 20 year plan designed to make Vaughan one of the most pedestrian and cycling friendly cities in Canada.

Black Creek Stormwater Optimization Study Municipal Class Environmental Assessment Master Plan

Completed in 2012, Phases 1 and 2 of the Black Creek Environmental Assessment identifies a number of proposed initiatives to meet the study goals of identifying flood improvement alternatives, water quality alternatives, and channel erosion improvement alternatives. These initiatives have been considered as part of the VMC Streetscape and Open Space Plan. Phases 3 and 4 of the VMC Black Creek Renewal Environmental Assessment are underway at the time of this Study.

Black Creek is a unique feature with the opportunity to be a focal point of the VMC. The VMC Streetscape and Open Space Plan aims to help ensure that the revitalized Black Creek becomes an integral part of the green public infrastructure within the Vaughan Metropolitan Centre in its design concept and through the provision of design guidelines.

VMC Municipal Servicing Class Environmental Assessment Master Plan

This study, completed 2012, assessed the VMC's future needs for water supply, sanitary and stormwater services. All new private development will be required to ensure that the peak flow generated by storms up to and including the 100-year return period event are attenuated to the 2-year post development flow rate. In addition, the volume management target is the capture and retention of 15 mm of every rainfall event over the proposed building footprint and landscaped area.

vivaNext Rapidway Streetscape Design

Working in partnership with Metrolinx and Infrastructure Ontario, vivaNext is designing and building a bus rapid transit (BRT) system along Highway 7, including within the VMC. The BRT system has the capability to be converted to a fixed-guided technology, such as light rail transit (LRT), once ridership reaches levels capable of supporting the capital and operating costs. "The Rapid Transit network is at the heart of the Region's Centres and Corridors strategy. The Rapid Transit network is the infrastructure backbone supporting the transformation of York Region into a mature urban area by concentrating growth and development within designated urban areas and along the Rapid Transit corridors that connect them."

(Report No. 4 of the Rapid Transit Public / Private Partnership Steering Committee, Regional Council Meeting of April 24, 2008.)



Figure 2.1: VMC as Part of Overall VivaNext System

VMCTTC Subway Station

An important development catalyst for the new downtown is the construction of a new subway station in the VMC as part of the Toronto-York Spadina Subway Extension. The VMC subway station will become the northern terminus on the University Spadina Subway Line, and as a result will serve a regional catchment base. The VMC subway station will be surrounded by high density mixed-use development and connected to the YRRT Bus Terminal, the vivaNext rapidway, transit square, and a special pedestrian-oriented local retail street on the north side of the station.

The subway station will also connect to the primary retail along Millway Avenue and its associated urban parks. Together these public and private initiatives have the potential to create an exciting mobility hub destination at the heart of the Vaughan Metropolitan Centre. To complement the mobility hub and the large density of people it will draw, a rich pedestrian, cycle and vehicular network is required.



Vaughan Metropolitan Centre Station

Located at the Highway 7 and Millway Avenue intersection

- Tail track structure
- Crossover box structure
- On street PPUDO
- Connection to:
- Viva Bus Transit on Highway 7
- Future YRT Bus Terminal

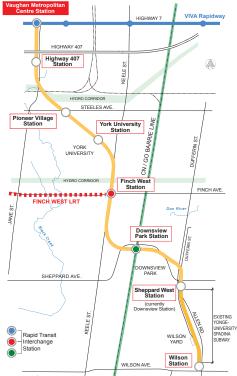


Figure 2.2: VMC as Part of TTC System (Map illustration © TTC and TYSSE)

2.2 Existing Conditions

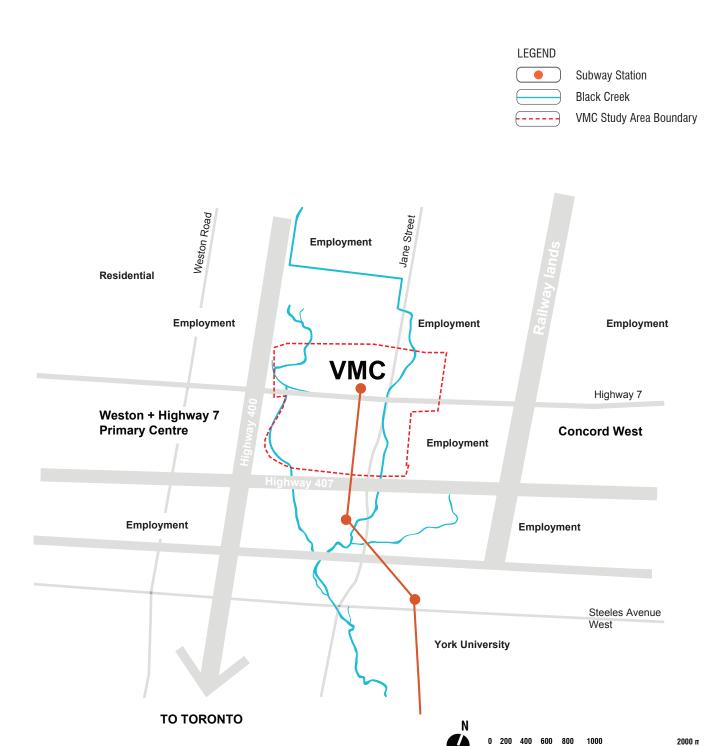


Figure 2.3: Existing Surrounding Land Use

Surrounding Land Use

The VMC is embedded in the heart of a major regional industrial area and transportation network. Highway 407 bounds the southern edge and Highway 400 bounds the western edge of the VMC. A planned Primary Intensification area is located on the west side of Highway 400. The Concord West community is located to the east of the VMC, separated by the MacMillan Rail Yard and employment lands. The lands east of Jane Street are made up of small, individually owned properties with low-scale manufacturing and industrial service uses.



Figure 2.4: Aerial Photo of Surrouning Land Uses

Existing Site Conditions

The Site is currently a combination of developed commercial property, light industrial development property, and undeveloped land. There are few areas where a consistent street edge is discernible due to discontinuous built form interspersed with vacant lots and surface parking lots. The site as a whole is characteristic of suburban or fringe development with large areas of undefined space. The streets do not promote urban life consistent with the stated ambitions of urban intensification, and the existing site lacks any cohesive qualities or sense of identity.

Existing development includes a large manufacturing/ distribution plant, a six storey office building built approximately 25 years ago, and a number of smaller industrial and retail-commercial uses. More recent development includes a wide range of large-scale retail formats (big box), hotels, smaller office buildings, and various entertainment and restaurant uses in an entertainment complex. Black Creek runs north-south through the site in a severely degraded condition.

For more information on the existing conditions, refer to the Phase 1 Report : Background & Analysis.

Comparative Scale

How Big is the VMC?

At full build-out, the Vaughan Metropolitan Centre will be comprised of over 30 city blocks.

This scale is similar to an area of downtown Toronto bounded by Dundas Street to the north, Front Street to the south, Spadina Avenue to the west and, Church Street to the east.

Downtown Markham is approximately 98 hectares in size, approximately half the size of the Vaughan Metropolitan Centre.

The VMC is approximately 190 hectares

0 200m 400m

Approx. 5 Minute Walking Distance (500m)

Approx. 1.7 km (1,700 m)

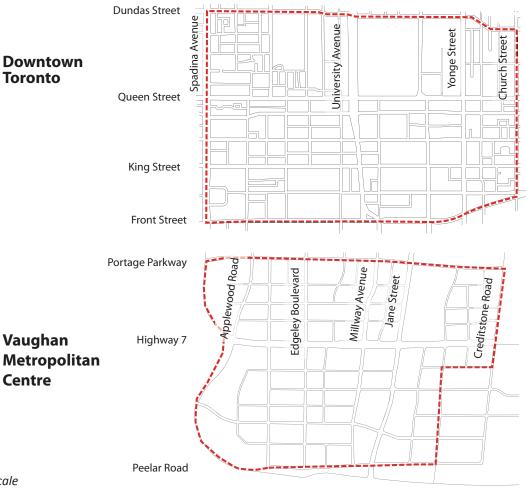


Figure 2.5: Comparative Scale

2.3 Land Ownership

The City of Vaughan owns existing stormwater management facilities in the SW and NE quadrants of the VMC. The Province of Ontario owns lands along the highways and fronting Jane Street. The Region of York owns lands along Highway 7 and Jane Street.

The vast majority of land within the Vaughan Metropolitan Centre is privately owned.

Private land ownership poses the most creative implementation challenge to establish a cohesive and connected public realm. The lands that are required to create the framework of the public streets, parks and open spaces envisioned by the Secondary Plan will need to be acquired and dedicated through the land development process as it occurs over time.

LEGEND

Private Lands



Figure 2.6: Public and Private Land Ownership

The relatively large scale of many land holdings, paired with their future development and redevelopment potential, also presents a big opportunity to implement innovative and sustainable infrastructure, such as a district energy system and sustainable water management.

Partnerships between landowners and between private enterprises and the City / Region are recognized as essential to create a sum greater than its parts. For the Secondary Plan vision to be realized, it must be shared and supported by both the public and private sectors.









Figure 2.7: Existing Site Conditions (Source: Google Earth)

2.4 Natural Heritage Context

Vegetation Communities

The City of Vaughan is in a transition zone between the Great Lakes – St. Lawrence and Carolinian floristic regions. Both floristic regions fall within the Mixed Wood Plains ecozone. The natural cover is predominately deciduous and mixed deciduous forest, with lesser amounts of meadow, thickets and wetland communities.

Situated near the southernmost edge of the City, the Vaughan Metropolitan Centre is located in Ecodistrict 7E-4. Ecoregion 7E corresponds to the Carolinian Forest Region which is also called the Deciduous Forest Region. The Carolinian forest region covers the southern-most portion of the province and Vaughan is at its northernmost edge. This ecoregion includes indigenous tree species such as Sugar Maple, American Beech, Eastern White Pine, Yellow Birch, Red Maple, Basswood, and Red Oak.

Vaughan is located within Zone 5b of the Natural Resources Canada Plant Hardiness Zone Map

(Vaughan Tomorrow, City of Vaughan Natural Heritage in the City, AECOM, Urban Strategies Inc., April 2010) (Black Creek Stormwater Optimization Study Municipal Class Environmental Assessment Master Plan Report (Phases 1 and 2), AECOM, May 2011)

Fauna

The following bird and butterfly species have been identified either within or in the vicinity of Vaughan Metropolitan Centre:

- Monarch Butterfly
- Red-tailed Hawk
- Northern Mockingbird
- American Kestrel
- Barn Swallow
- American Goldfinch
- Golden-winged Warbler
- Canada Warbler
- Common Nighthawk
- Bobolink
- Eastern Meadowlark
- Chimney Swift

"A single priority species for conservation, the Northern Mockingbird (Mimus polyglottos), was identified within the vicinity of the Highway 7 and Highway 400 interchange", within cultural meadow habitat. "The Northern Mockingbird is a highly adaptable species commonly encountered in urban areas." (Viva Next H2 VMC, Highway 7, Vaughan Natural Sciences Report)

The Regional landscape provides the basis for the identification of "Landscape Archetypes" in the Plan that will inform the planting palette in the VMC

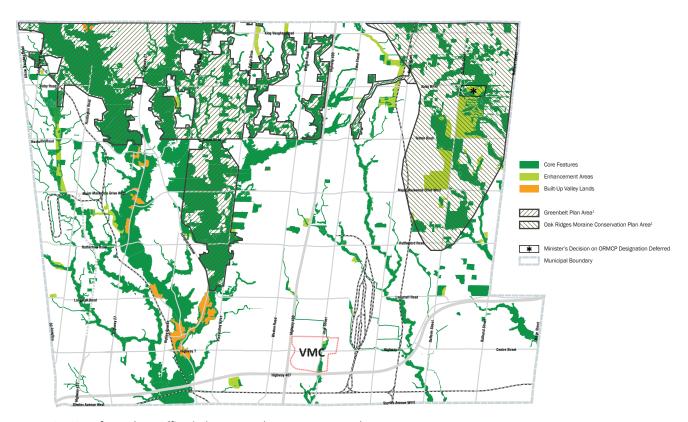


Figure 2.8: City of Vaughan Official Plan Natural Heritage Network



The species marked with an asterisk (*) are priority species for conservation that can be found in cultural meadow habitat currently located within the study area.

Ensure development in the VMC both anticipates impacts from and mitigates potential impacts on climate change.

(5.0 VMC Secondary Plan)

Climate

The Humber watershed experiences a continental climate. The Great Lakes moderate temperatures surprisingly far inland from Lake Ontario, decreasing summer temperatures and increasing the number of frost free days. This allows for the growth of plant species, such as the Carolinian species present in the Vaughan Metropolitan Centre that otherwise occur at lower latitudes.

The watershed is influenced by warm, moist air masses from the south and cold, dry masses from the north. In an average year, precipitation in the Humber watershed typically ranges from 798 to 933 mm. The most precipitation occurs during the summer months (June, July and August).

Global climate change is likely to affect the climate of southern Ontario. The weather is expected to become more unpredictable, with greater variations in precipitation and increases in extreme weather. The implementation of green infrastructure in the Vaughan Metropolitan Centre is an important move in order to mitigate the causes and effects of climate change.

(Humber River Watershed Plan - Pathways to a Healthy Humber Toronto and Region Conservation Authority, 2008)

Microclimate

Seasonal Winds

In the winter months (November through April), winds from the west, north, west-southwest and north-northwest directions prevail. Stronger winter winds (greater than 15 km/hr) are most prevalent from the westerly and northerly directions. For blowing snow events (snowdrifting), winds from the southwest through north to east directions are the most important design considerations.

In the summer months (May through October), winds from the west, north, and north-northwest are the most frequent.

During summer and winter seasons, westerly winds are prevalent.

Trees play an important role in mitigating human health risks associated with air pollution as well as mitigating climate change.

Air Quality

Particulate matter (PM) air pollutant sources range from industrial smokestacks to automobile exhaust pipes.

Between 2003 and 2012 in York-Durham Region, the highest total number of days with smog was 48 days with 14 smog advisories issued by the Province.

Trees play an important role in mitigating human health risks associated with air pollution as well as mitigating the causes and effects of climate change. Trees and shrubs in Vaughan remove approximately 350 metric tonnes of air pollution (CO, NO2, O3, PM10 and SO2).

("Expanding the Urban Forest — One Tree at a Time", November 2012, Parks & Forestry Operations, City of Vauqhan)

Black Creek is a tributary of the Humber River and historically provided water habitat for 18 species

Topography

The topography of the site is generally flat, though the site slopes slightly from north to south with a north-south ridgeline roughly aligning with Millway Avenue.

Black Creek

Black Creek is a tributary of the Humber River, and is included in the Natural Heritage Network identified within the City of Vaughan Official Plan. Black Creek is one of the many watercourses that cut across the South Slope / Peel Plain physiographic region, draining southward to Lake Ontario.

The headwaters of Black Creek begin north of the Vaughan Metropolitan Centre in the City of Vaughan, and the remaining larger area of the subwatershed is located in the City of Toronto. Many of the historical tributaries of Black Creek have been eliminated as a result of past agricultural or urban development practices.

Fish

Black Creek provides direct warm water habitat. Detailed field investigations carried out during the 2010 for the proposed Toronto-York Spadina Subway Extension identified a number of fish species that currently inhabit a segment of Black Creek within the VMC. The species include Blacknose Dace, Bluegill, Brook Stickleback, Common Carp, Common Shiner, Creek Chub, Golden Shiner, Horneyhead chub, Pumpkinseed and White Sucker. All the species are native with the exception of the Common carp. Historically, Black Creek supported 18 species of fish. However, the system was highly altered by development when reaches of Black Creek were channelized to mitigate flooding.

Current Condition

The Black Creek subwatershed has approximately 48% impervious cover. As a result, flooding has become a significant hazard and runoff is flashy with relatively high peak flows during storm events. Continued urbanization in the Black Creek subwatershed is increasing surface water runoff, total flow volumes, watercourse instability and erosion. Surface water quality in the Black Creek is currently classified as very poor. The Black Creek experiences warm, unstable thermal conditions and has significant in-stream barriers.

(Black Creek Stormwater Optimization Study Municipal Class Environmental Assessment Master Plan Report (Phases 1 and 2), AECOM, May 2011)

(Humber River Watershed Plan - Pathways to a Healthy Humber Toronto and Region Conservation Authority, 2008)

Depth to Groundwater

Groundwater is an important consideration to the planning and design of development projects within the Vaughan Metropolitan Centre.

In the Vaughan Metropolitan Centre, shallow groundwater varies from approximately 1 to 5 meters below ground surface in the Upper Sand / Silt deposits. Groundwater in the Lower Till is significantly lower at approximately 25m below ground surface.

In the 1980's, an artesian well condition was found at Jane Street and Highway 7 when sewer line work was undertaken.

The segment of Black Creek running through the Vaughan Metropolitan Centre is classified by the TRCA as "Highly Sensitive" hydrogeological sensitivity (Glacial Lake & Outwash Deposits).

(Humber River Watershed Plan - Pathways to a Healthy Humber Toronto and Region Conservation Authority, 2008)

Depth to Bedrock

The depth to bedrock is estimated to be greater than 50 metres below ground surface.

Soils

The VMC is located within the South Slope/Peel Plain physiographic region of southern Ontario.

The VMC is covered by a gently rolling plain of glacial soils such as till and glaciolacustrine deposits. In places in the VMC, till contains isolated and thin lenses of sand, silty sand and gravely sand which could serve as a shallow overburden aquifer.

The surficial soils within the VMC are predominately comprised of sandy, silty, clayey till and fine-textured glaciolacustrine deposits. Available mapping indicates that the native soils consist of Chinquacousey Clay Loam, Halton Clay and Peel Clay. The clay is heavy in texture, medium acidic and more calcareous than the underlying shaley till. The soil has imperfect drainage.

(Black Creek Stormwater Optimization Study Municipal Class Environmental Assessment Master Plan Report (Phases 1 and 2), AECOM, May 2011)

2.5 Cultural Heritage Context

The landscape within the Vaughan Metropolitan Centre has been transformed in recent human history from an agricultural landscape, to an industrial landscape, to the commercial uses that are predominant today.

At the intersection of Jane Street and Highway 7, the community of Edgeley was established circa 1800 by settlers from Somerset County, Pennsylvania.

Edgeley's lands were fertile, and Edgeley became well known for growing fruits, mainly apples. Almost the entire landscape of Edgeley was covered in orchards, most notably around today's Edgeley Boulevard.

A sawmill was first established in Edgeley in the early 1800s. Later, other mills were developed for the production of cider and shingles. A steam powered shingle mill was located on the northwest corner of Highway 7 and Jane Street. A hotel was located on the northeast corner, and a general store on the southeast corner, where the Edgeley post office was located until 1960. Black Creek provided water power for the settlers in the area. Some of the buildings from the former community of Edgeley can be found today at Black Creek Pioneer Village, administered by the Toronto and Region Conservation Authority.



Figure 2.9: Pre-1978 (Agricultural)



Figure 2.10: 1978 (Industrial)



Volume 2 Streetscape and Open Space Plan

3.0 Concept

- 3.1 Landscape Concept
- 3.2 Placemaking
- 3.3 Structuring Landscape Elements



3.1 Landscape Concept

The Landscape Concept structures a Blue - Green Urban Network of public streets, mews, parks and open spaces based upon the VMC Secondary Plan.

Together, this Blue-Green Urban Network is a system of places and connections where leisure, recreational, cultural and environmental functions mix and overlap at various scales and intensities. The network will develop incrementally over time as development occurs.

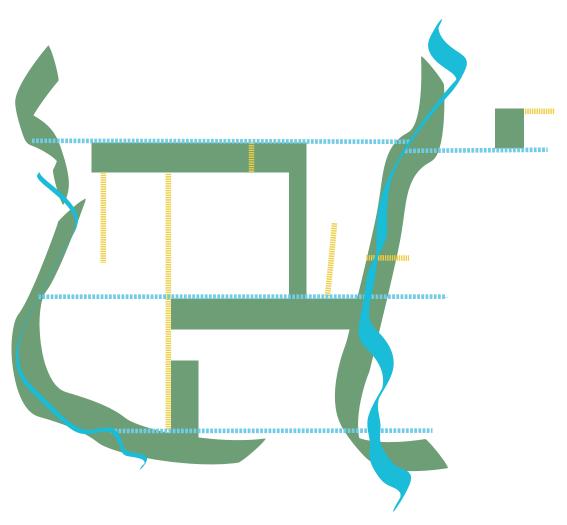


Figure 3.1: Landscape Concept

The Blue Network

The Blue Network celebrates the presence of water in the Vaughan Metropolitan Centre. The abundance of water, both above and below ground, is an important resource, design consideration, and placemaking opportunity. The objectives of the Blue Network are to create a visible urban network of water for the downtown and to minimize the impact of development on the natural water cycle.

A Revitalized Black Creek

The most prominent natural heritage feature in the downtown is the north-south spine of the landscape framework.

Blue Streets

Blue Streets extend laterally outwards from Black Creek into all four precincts of the VMC. Blue Streets are public streets where low impact development measures can be most easily implemented to manage stormwater with maximum benefit. These special streets will treat water as both a resource and as a design feature, and will leverage the adjacent east-west urban parks in their design.

Parks and Open Spaces

Large-sized parks and open spaces are important areas to infiltrate, filter and store water. Stormwater management facilities and water features will be designed as both aesthetic and functional components of parks and open spaces in the VMC.

Street Trees

To maximize the stormwater and other benefits that street trees can provide, street trees need to be planted in conditions that will allow them to reach mature size. Additionally, in certain locations, the use of below-grade structural soil cells will allow for the capture, conveyance, filtration, and storage of stormwater.

Individual Development Sites

Private developments are encouraged to contribute to the blue network through the integration of water into their site designs. Stormwater volume and quality performance goals for new development and redevelopment will provide enhanced protection for water resources.

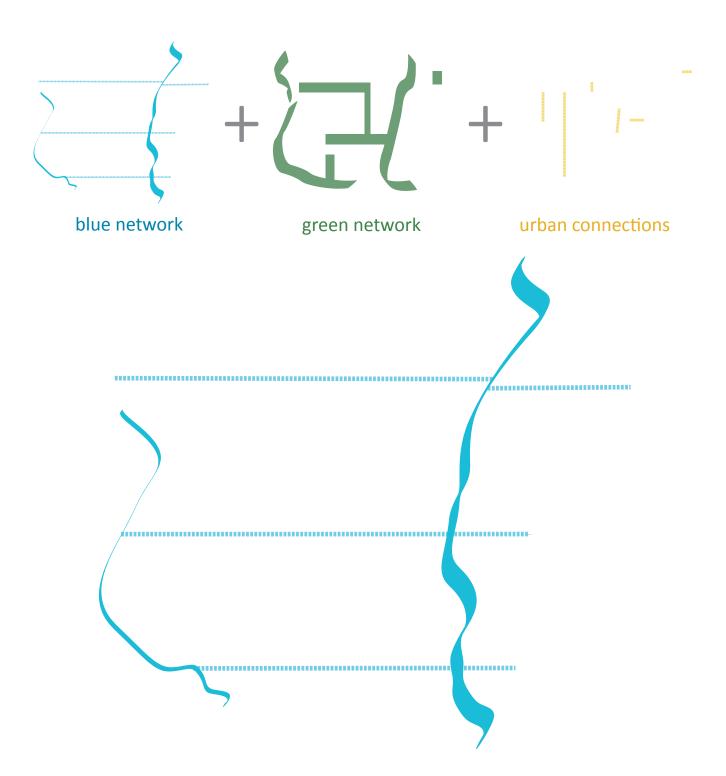


Figure 3.2: Blue Network

Water and Sense of Place

Within the Vaughan Metropolitan Centre:

- A landscape-based approach to water management supports sustainability.
- Low Impact Development technology and green infrastructure techniques are promoted through demonstration projects and monitored to facilitate data analysis, knowledge growth, and to inform future design decisions.
- Stormwater management and water features will be designed as both aesthetic and functional parts of the streetscapes, parks, and open spaces.
- Trees will be planted and maintained correctly to maximize the stormwater benefits they are capable of providing at mature size.
- The revitalization of Black Creek will celebrate the significance of water, the natural heritage legacy, and enhance quality of life for future generations of residents.
- Education, interpretation, and public art may feature water themes to highlight the presence and role of water in city systems.

Sustainable water management "respects water as a life sustaining resource and a powerful force that shapes our landscape."

TRCA, Building the Living City 10-Year Strategic Plan 2013 – 2022



The Green Network

The Green Network is a connected series of public open air destinations, including parks and environmental open spaces. This network provides a green framework that structures a livable and sustainable downtown.

Parks

Parks include urban parks, neighbourhood parks, public squares, and the Black Creek. These parks infuse each neighbourhood within the VMC with greenery and vegetation, acting as a hub for the local community's recreational activities.

Environmental Open Spaces

Planting within environmental open space aims to contribute significantly to the tree canopy coverage for the VMC. These spaces provide a natural buffer from the adjacent highways.

Trees and Sense of Place

In the VMC, the target tree canopy coverage is 30%. Trees planted in parks and open spaces, along streets, and on private lands, should total at least 30% coverage based on mature canopy size. The urban forest is green infrastructure that provides environmental, social, health and economic benefits.

The establishment of a robust urban forest is vitally important to create a desirable environment for people to live, work and visit - especially given the proximity to highways, rail infrastructure, and light-industrial uses. Trees contribute to reduced stress and improved physical health of people. Street trees extend pavement surface life through shading, provide more comfortable microclimates

for pedestrians, and create a buffer between moving traffic and pedestrians. Trees actively remove carbon dioxide and other greenhouse gases from the air, prevent soil erosion, provide food, nesting, cover and shelter wildlife, shade hard surfaces to reduce the heat island effect, shade buildings to reduce energy use, and mitigate air, dust, noise, heat and chemical pollution.

Trees and plants play an important role in the management of surface water, reducing runoff by intercepting rain, retaining stormwater, and allowing for infiltration. Evapotranspiration capacity for trees is closely tied to the canopy size and therefore the health and longevity of trees to maturity must be carefully considered and monitored in the VMC.

Urban Connections

The Urban Connections provide additional connectivity within the urban context in support of the Blue and Green Networks and augment the streetscape fabric associated with the road system to ensure maximum connectivity for pedestrians and cyclists within the VMC. Generally the urban connections take place in situations where large development blocks intervene between green spaces to provide an enhanced, finer grained, pedestrian system connected to the blue/green networks. Often these take the form of mews, pedestrian walkways, service accesses and park access points.

Mews

A fine grain layer of mews introduce an interesting relationship between development parcels and the streetscape network. Mews provide an enhanced level of mid-block connectivity that prioritize the pedestrian and walkability.

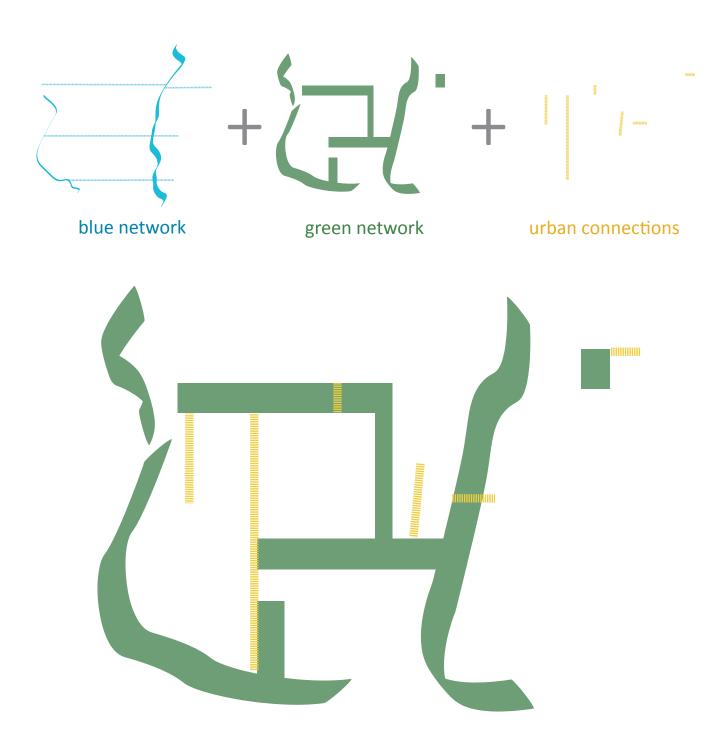


Figure 3.3: Green Network and Urban Connections

3.2 Placemaking

Landscape Archetypes

The archetypal landscapes of the region provide a rich design palette and common language for the Vaughan Metropolitan Centre's public realm.

Archetypes can be mixed, superimposed, and creatively synthesized with contemporary design, urban programme, architecture, and infrastructure to create urban spaces that are multi-functional, responsive, and connected to the larger regional landscape matrix. For example, a public square may collect and store water (wetland). An urban park may employ rows of flowering trees to structure space and celebrate spring (orchard). An undeveloped block of land could by planted as a meadow with temporary landscape installations as an interim solution to enhance the first phase of a development.

Incrementally, the public realm becomes a mosaic of performative spaces. Use of the archetypal landscape palette brings water, biodiversity, and social activity together to achieve the vision of a beautiful, healthy and resilient city.

Landscape archetypes are described in detail in Section 4.2 Landscape Strategies.

Archetype arche | type

An original which has been imitated; a prototype

Oxford Dictionary



Mixed Deciduous Forest



Woodland Grove



Meadows, Grasslands + Hedgerows



Orchard



Wetland



Creek

Food Network

The City of Vaughan has a living cultural heritage connected to growing food. This living food network includes farms, urban farmer's markets, local food-related businesses, nurseries, and a widespread sense of pride for growing fruit trees, vegetables, and beautiful gardens. The City of Vaughan Community Gardens Policy encourages a community culture that places a priority on sustainability and promotes the cultivation of local, healthy and affordable food within the community. Within the VMC, the connection to with the local food network can be implemented through:

- Community gardens
- Farmers markets
- Planting palette that supports biodiversity and cultural heritage
- Public realm spaces that are designed to support social activities associated with the local food network
- Landscape connections to the orchards of the historic Village of Edgeley



Sustainable Urbanism

Downtown will be a model of sustainable development.

(2.0 VMC Secondary Plan)

A sustainable approach to city-building will support the City's economic development strategy to attract residents, employees, employers and visitors to a vibrant, urbanized, mixed-use downtown. Together, we are in a unique position to create a kind of urbanism that speaks to a holistic approach to life, including social and environmental responsibility, social interaction, a place for families, and the appreciation of beauty, art and culture.

A successful public realm provides a multitude of social, environmental and economic benefits to the downtown, including:

- To create a desirable and healthy quality of life that attracts people and investment
- To support entrepreneurship, productivity, and social collaboration
- To support commercial, entertainment, retail, cultural and living spaces
- To increase the resiliency of city systems for climate change (future-proofing the city)

Opportunities to explore wind power and solar harvesting are encouraged within the VMC to create renewable sources of energy. New sustainable products are available that make such technologies suitable for urban environments.

Figure 3.4 provides a graphic summary of the initiatives and innovations related to urban sustainability planned for the Vaughan Metropolitan Centre. These initiatives will enable the VMC to be environmentally, socially and economically sustainable in the future.

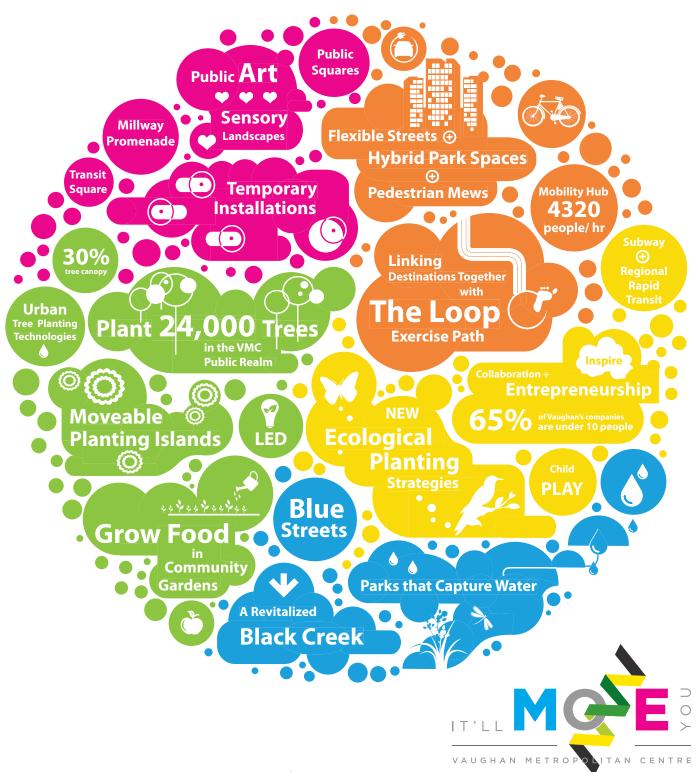


Figure 3.4: Sustainable Initiatives and Innovations for VMC

3.3 Structuring Landscape Elements

Buildings, streets and open spaces should be designed and built for permanence and elegance.

(3.10 VMC Secondary Plan)

Intersections + Gateways

Throughout the VMC, intersections are organized into a hierarchy of gateway, major, and minor intersection types. These types are used to join varying conditions together at the streetscape level to create a unified public realm.

Gateway intersections convey a sense of arrival and are distinguishable places of change within the urban landscape. This can be achieved through the architectural articulation of space and the introduction of specialty features, such as special paving, lighting or public art. The most significant gateway within the VMC is the mobility hub located at Millway Avenue and Highway 7. This gateway acts as a central node and point of entrance into the VMC for people arriving by transit. Gateways should incorporate the design guidelines and elements outlined in Section 6.0. Major and minor intersections perform as joints that bring together all the varying urban conditions at grade.

Major intersections highlight high volume pedestrian and transit interfaces, while minor intersections connect the local neighbourhood fabric. Mews intersections are a special development condition where breaks are introduced into the block to allow for enhanced pedestrian connectivity. As such, the intersection design at these locations must be designed for public pedestrian access and interest.

Nodes

Nodes are specific points within a city that have name or place recognition value or are junctions of key paths. Nodes act as points of destination within a city that develop over time.

Landmarks

A landmark is an object or feature that is easily seen and recognized from a distance. Landmarks help orient people within the city for navigation, and also contribute to the sense of place.

- Black Creek
- VMC subway station entrance building
- Transit square
- Parks and public squares
- Public art
- Gateway designs
- High-rise buildings that showcase architectural excellence

Views

Spatial definition within the city is achieved through the structuring of buildings and the spaces between them. This relationship is enhanced and complemented when special view corridors are created and protected through planning.

The VMC Streetscape and Open Space Plan highlights important views within the urban structure of streets, parks and open spaces defined through the Secondary Plan. As development progresses in the Vaughan Metropolitan Centre, these important view corridors should be protected and enhanced.

LEGEND Mobility Hub Gateway Intersection Gateway Intersection Major Intersection Minor Intersection Mews Intersection View Corridor Park Network



4.0 Parks + Open Space

- 4.1 Vision
- 4.2 Landscape Strategies
- 4.3 Classifications
- 4.4 Public / Private Network
- 4.5 Design Guidelines



4.1 Vision

Develop a generous and remarkable open space system.

(3.7 VMC Secondary Plan)

As a green framework for the Vaughan Metropolitan Centre, the parks and open space system is important to achieve the vision of the VMC Secondary Plan. This green framework will be the foundation for a distinct, walkable and successful public realm. The amount of parkland in the VMC is responsive to the planned population and their needs and desires for outdoor amenities, nature and recreation.

A resilient green infrastructure framework

An Urban Approach for the Future

Building upon the Secondary Plan, the Streetscape and Open Space Plan outlines an urban approach to parkland, including the creation of a new classification of urban parks.

The future health and well-being of the residents of the Vaughan Metropolitan Centre will depend on clean air, access to green space, access to sunlight, and on the creation of vibrant sustainable neighbourhoods. As green infrastructure, the Plan supports the following key functions of parks and open spaces within a dynamic urban ecosystem:

- To strengthen the social fabric and foster citizenship
- To tell the story of place
- To capture, store and clean water
- To reduce flooding from storms
- To produce oxygen and cleanse pollutants from the air
- To regulate climate and microclimate
- To strengthen biodiversity
- To support the psychological and physical health and wellness of people by providing healthy recreation opportunities and aesthetic / biophilic improvements
- To enhance surrounding development, maximize value, and promote investment





Environmental Open Space
Black Creek
Urban Parks
Neighoourhood Parks
Mews
Urban Squares
Potential School Site
Potential Community Facility

Everyone who lives within the VMC should be within a five minute walk of a park.

(3.7 VMC Secondary Plan)



A Layered System at Multiple Scales

The parks and open space system is envisioned to become a varied collection of parks, squares and open spaces closely knit together with an urban street and mews circulation network. The layered and connected system is designed to encourage and support a culture of walking, cycling, and outdoor activities year round.

The Landscape Concept considers the Vaughan Metropolitan Centre at two scales - the Region and the City — given its strategic position as a designated urban centre in the Region of York and as the new downtown for the City of Vaughan.

The parks and open space system further defines scale relationships to also include Neighbourhood and Site scales. By choosing scale properly and thoughtfully, we take the first step to building a successful public realm.

At the Regional Scale:

- Connected to the regional watershed, the revitalization of Black Creek within the Vaughan Metropolitan Centre boundaries creates a structuring landscape feature for the urban fabric.
- The vision for the parks and open space system reflects the four pillars of the Toronto and Region Conservation Authority's commitment to healthy rivers and shorelines, green space and biodiversity, sustainable communities, and business excellence.
- In the VMC, a language of regional landscape archetypes provides a design palette for the public realm. Through this approach, residents can build deeper understanding and enjoyment of urban ecosystems connected to the larger landscape of the region.

At the City Scale:

- The environmental open spaces, the urban parks, the major public squares, and Black Creek are planned as VMC-wide destinations.
- Millway Avenue promenade (urban park) connects
 the southern VMC to the mobility hub. As a primary
 retail street with a generous public realm, and with
 direct access to the mobility hub, the promenade is
 poised to become the cultural and social urban spine
 for the downtown.
- Black Creek is envisioned as a central landscape feature for the VMC, designed in coordination with the future conversion of Jane Street to a rapid transit corridor. Fingers of blue (blue streets) are planned to extend laterally outwards from the creek to connect water into all the neighbourhoods.
- Around the highway edges, a robust forest boundary provides a green backdrop for the downtown's western and southern boundaries.

At the Neighbourhood Scale:

 At the local scale, neighbourhood parks and local public squares will become defining elements and centres of social activity for each neighbourhood within the VMC. People will be able to walk or bike to work, school, and a nearby neighborhood park.

At the Site Scale:

- At the site scale, small, publicly-accessible private outdoor spaces, such as courtyards, pocket parks, passageways, and gardens will link into the public realm network.
- Benefits to private development may include improved rentability and saleability of properties and units, marketing and promotional opportunities, and improved property values related to better visual amenity and noise attenuation, energy savings, and biophilics.

4.2 Landscape Strategies

The development of parks and other open spaces in the VMC will be as important as the development of buildings.

(6.0 VMC Secondary Plan)

The Streetscape and Open Space Plan articulates the parks and open space system outlined in the VMC Secondary Plan with the following landscape strategies:

- 1. REGIONAL LANDSCAPE: Landscape Archetypes as a common language
- 2. URBAN RECREATION: Develop new "urban format" parks and open spaces within the VMC
- 3. MOBILITY: Mobility hub as the City Centre
- 4. NEIGHBOURHOODS: Develop parks as neighbourhood focal points
- 5. SOCIAL SPACES: Allow spaces for gatherings, socialization and celebrations
- 6. PLANT TREES: Infuse VMC with environmentally effective and innovative tree planting solutions
- CELEBRATE WATER: Expand presence of the Black Creek into neighbourhoods, parks and streetscapes
- 8. TEMPORARY INSTALLATIONS: Enable temporary landscape interventions
- 9. EXPERIENTIAL LANDSCAPES: Create identity through meaningful landscape design
- 10. CONNECT: Build a pedestrian and cyclingconnected network and connect with private outdoor amenity spaces



Regional Landscape: Landscape Archetypes as a common language

- Landscape archetypes of the region meadow, woodland grove, creek, orchard, forest and wetland – can be bundled together as a series of stories to create identity through meaning, and to apply a performative approach to landscape.
- Designers may draw inspiration from the planting palette and ecological/ operational functions of archetypes – applying contemporary urban programme and operations, and translating them into contemporary urban language.
- In this way, archetypes provide a conceptual starting point to achieve the vision of a beautiful, meaningful, and resilient public realm that is connected to the regional landscape.



Mixed Deciduous Forest

The mixed deciduous forest is associated with dynamic qualities such as the seasonal appearance and disappearance of the tree canopy, changes of leaf colour, the play of light and deep shadow, and the sound and movement of birds. The Archetype may be applied to clean air, attenuate noise attenuation, sequester carbon, create micro-climates, mitigate urban heat island, and to generate and renew soil and vegetation.

Functions

- Capture and infiltrate rainwater
- Shelter from northwest winter winds
- Light shade from summer sun
- Filter air pollution
- Filter noise pollution
- Habitat and food source for biodiversity
- Define spaces and boundaries
- "Green" for psychological health and visual quality
- Visual screening

Potential Expressions

- Mixed deciduous and coniferous trees may be used to provide buffering from the highways, and as a structuring device to define the edges of the downtown
- · Connections for wildlife
- Use of topography and berms
- Combined with recreational trails and interpretive features
- Potential for public art, especially at gateway locations
- * Planting palette provides examples only. Refer to Appendix D for a full list of recommended species.

- Pinus strobus (White Pine)
- Carya cordiformis (Bitternut Hickory)
- Quercus macrocarpa (Bur Oak)
- Amelanchier canadensis (Serviceberry)
- Tilia cordata (Little Leaf Linden)
- Populus tremuloides (Trembling Aspen)















Woodland Grove

The Woodland Grove is characterized by dappled sunlight and seasonal changes in colour and texture. The Archetype may be applied to capture and infiltrate rainwater, provide light shade protection, shelter from northwest winter winds, and to define urban spaces.

Functions

- Capture and infiltrate rainwater
- Shelter from northwest winter winds
- Light shade from summer sun
- Filter air pollution
- Filter noise pollution
- Habitat and food source for biodiversity
- Define spaces and boundaries
- "Green" for psychological health and visual quality
- Visual screening

Potential Expressions

- Deciduous trees are a light visual screen that may define structured yet permeable edges and spaces in urban parks and public squares
- Urban experiences of refuge and contemplation
- On blue streets, combine trees with L.I.D. measures and pedestrian amenities

- Tsuga canadensis (Hemlock)
- Gymnocladus dioicus (Kentucky Coffeetree)
- Quercus rubra (Red Oak)
- Quercus bicolor (Swamp White Oak)
- Amelanchier laevis (Downy Serviceberry)
- Asclepias tuberosa (Butterfly Milkweed)















^{*} Planting palette provides examples only. Refer to Appendix D for a full list of recommended species.

Meadows, Grasslands + Hedgerows

The archetypes of meadows, grasslands and hedgerows are rich in possibilities for invention, transformation and experience in the VMC. Meadows, grasslands and hedgerows could be used to bring the strong agricultural ties of Vaughan into the contemporary downtown. Recontextualized into an urban landscape, meadow landscapes function to capture and infiltrate water for groundwater recharge and provide important food and habitat for butterflies, bees and birds. A meadow could also be a temporary, impermanent landscape designed to give character to spaces in between buildings until (re)development occurs.

Functions

- Habitat and food source for biodiversity (including butterflies, bees, birds)
- Capture and infiltrate surface water
- Soil regeneration
- Flexible space

Potential Expressions

- Open landscape spaces that may include lawn areas and/or pathways to enrich the recreational trail system
- May be re-contextualized into ecological-based planting strategies for urban streetscapes and parks
- Provide flexible sites for sculpture and artists working in the landscape
- * Planting palette provides examples only. Refer to Appendix D for a full list of recommended species.

- Pinus resinosa (Red Pine)
- Quercus alba (White Oak)
- Rhus typhina (Staghorn Sumac)
- Cerastium arvense ssp. strictum (Field Chickweed)
- Geum triflorum (Prairie Smoke)
- Schizachyrium scoparium (Little Bluestem)















The Orchard

The Orchard is a cultural landscape that reflects the heritage of Edgeley, a historic settlement established circa 1800 at Jane Street and Highway 7. Edgeley's fertile soils were extensively planted with fruit trees including apple orchards. Today's street names, Applemill, Buttermill, Applewood and Edgeley, recall this cultural past.

Functions

- Structure spaces
- Define pedestrian flows
- · Habitat and food source for biodiversity
- Food production/ market

Potential Expressions

- Rows of medium-sized ornamental flowering trees to create and structure space and direct pedestrian flows
- Flowering ornamental street trees on selected local streets to celebrate the heritage of Edgeley
- Farmers market opportunities
- Public art opportunities
- Community gardens

- Malus (Crabapple)
- Prunus (Cherry, Plum)
- Pyrus calleryana (Callery Pear)
- Fragaria virginiana (Common Strawberry)
- Lavandula angustifolia (Lavender)
- Monarda fistulosa (Wild Bergamot, Bee Balm)





^{*} Planting palette provides examples only. Refer to Appendix D for a full list of recommended species.

Wetlands

Wetlands are places where terrestrial and aquatic habitats meet. They are nutrient-rich ecosystems that are either seasonally or permanently covered by shallow water. Wetlands improve the quality of our waters. They slow drainage flows from developed areas, reducing floods, filtering out pollutants and trapping sediments.

Functions

- Store, filter and infiltrate surface water
- Recharge/ discharge of groundwater
- Flood buffer by absorbing peak flows
- · Habitat for plants, fish and wildlife

Potential Expressions

- Constructed wetlands, seasonal wetlands, and infiltration features
- With stormwater management ponds
- Within floodplains along Black Creek
- Passive recreational trails, viewing areas and interpretive features
- Blue Streets paving and planting, L.I.D. measures

- Thuja occidentalis (White Cedar)
- Cornus Foemina (Gray Dogwood)
- Salix discolor (Pussy Willow)
- Asclepias incarnata (Swamp Milkweed)
- Lysimachia ciliata (Fringed Loosestrife)
- Juncus tenuis (Path Rush)





^{*} Planting palette provides examples only. Refer to Appendix D for a full list of recommended species.

The Creek

The flows of water, both above and below ground, are a valuable natural resource in the Vaughan Metropolitan Centre. The qualities of water - continuous movement, light reflection, sound, and cooling – are important placemaking elements for the contemporary urban environment.

Functions

- Transport water
- Cooling of the air in summer
- Aquatic and riparian habitat

Expression

- Black Creek renewal as public amenity
- Bioswales and rain gardens along Blue Streets and adjacent parks leading to the stormwater management ponds
- Water play and water features within parks and squares

- Salix amygdaloides (Peachleaf Willow)
- Sambucus racemosa (Red Elderberry)
- Baptisia alba (White Wild Indigo)
- S. novae-angliae (New England Aster)
- Carex atherodes (Awned Sedge)
- Scirpus cyperinus (Cotton Grass Bulrush)





^{*} Planting palette provides examples only. Refer to Appendix D for a full list of recommended species.

Urban Recreation: Develop new "urban format" parks and open space within the VMC

- Urban, as opposed to traditional suburban recreation facilities will be implemented in the VMC.
- Generally, large suburban parks with play fields are not appropriate given the density targets and availability of large parcels of land within the VMC.
- The use of natural materials, interesting topography and innovative spaces will provide the context inspiration for parks and open space design.
- Site amenities should be creatively design to function as play structures.

Contemporary

expression of facilities integrated within the

landscape fabric of parks and open spaces





Mobility: Mobility Hub as the City Centre

- The hub is a social anchor, the central point in the downtown where regional and local intersect.
- Integrate and connect transportation facilities with public space and development to become a destination not only for travelers, but also for the greater public. Transit square becomes a central destination for the VMC. A pedestrian-first street stitches the hub into westerly neighbourhoods.
- Millway Avenue promenade becomes the social and cultural urban spine, activated by a retail edge.
- Design the hub as a memorable place that is part of urban daily life (mixed with development and public space).
- Development with civic values that enhance the public character.



Neighbourhoods: Develop parks as neighbourhood focal points

- Each of the four quadrants has its own "living room", or neighbourhood park, where people can meet and talk and children can play.
- Parkland will be adefining element for each neighbourhood in the VMC, with adjacent buildings framing the park space and with active uses at grade.
- The character of each of the VMC's future neighbourhoods will be reflected by its park, and conversely the character of its park will be influenced by the neighbourhood.

Park
Neighbourhood
Public Square
Potential School Site
Potential Community Facility



Social Spaces: Allow spaces for gathering, socialization and celebration

- Within each of the four neighbourhoods there will be many different types and sizes of social spaces, from larger scale district parks to smaller urban parks, pedestrian mews and publicly accessible private spaces.
- These spaces will be focused on human comfort within the space. This includes wind and weather protection, sun / shade, safety and security, and places to rest, etc.
- All of the social spaces within the VMC will provide a variety of seating options to accommodate a wide variety of gatherings and social scenarios.

"Sociability, once attained, becomes an unmistakable feature of a space."

- Project for Public Spaces



Plant Trees: Infuse VMC with environmentally effective and innovative tree planting solutions

Planting trees is an easy first move to define space, direct views, and create a sense of place. The development of a robust urban tree canopy will also provide vital ecosystem services for the downtown as it develops into a dense urban fabric.

- The VMC has an overall target of 30% tree canopy coverage.
- Street trees will be planted according to soil, species and planting guidelines to increase health and longevity.
- The large size east-west urban parks and environmental open spaces provide big opportunities for a robust tree growth. Strata parking should be minimized to allow for large trees that will grow to maturity.

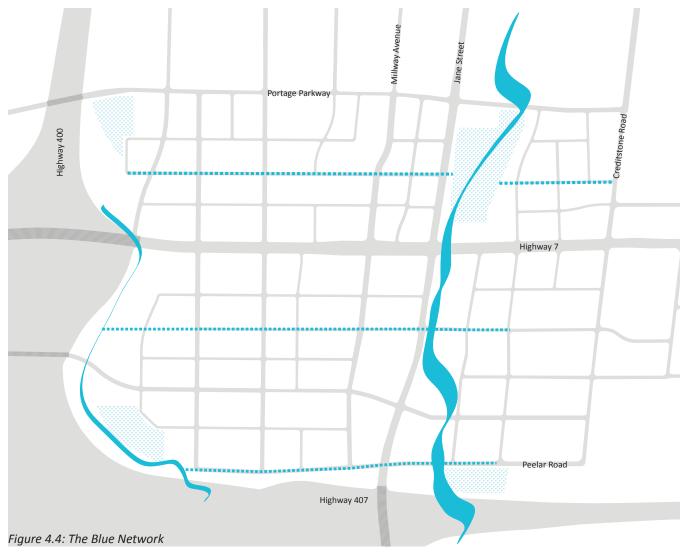


30% tree canopy coverage

Celebrate Water: Expand presence of the Black Creek into neighbourhoods, parks and streetscapes

- Black Creek as the central landscape spine of the VMC.
- Blue Streets extend laterally into all four neighbourhoods.
- Water conservation, infiltration, collection and harvesting in parks and open spaces.





Temporary Installations: Enable temporary landscape interventions

Landscape is a powerful tool to shift perspectives and engage the public in the build-out of the Vaughan Metropolitan Centre.

- Marketing: Exciting landscape installations may be utilized as part of a marketing strategy to attract people and interest to individual developments, and to the VMC as a whole. Temporary installations immediately create destinations and nodes of social activity.
- Spatial definition during the downtown's transition:
 Temporary and permanent landscape interventions immediately provide spatial definition and structure to what is today an ambiguous and undefined landscape of transition. The planting of trees, seeding of meadows etc., establishes a sense of place that will evolve and intensify as the downtown develops over time.
- Public Realm programming: On an ongoing basis, public realm design and programming will use temporary landscape components that are moveable or less permanent in nature for streetscapes and parks. Temporary ice rinks, kiosks, and warming stations create social hubs in the winter months. Moveable seating and planting may be inserted to activate commercial areas in warm weather. Moveable planting tubs allows for less hardy trees to be moved to more protected areas in the cold winter months.



Experiential Landscapes: Create identity through meaningful landscape design

- If a public space is designed to be an experience for people, a sense of place is created because it is memorable.
- Sensory-rich landscapes that appeal to the sensory perceptions of touch, sounds and movement, smell, temperature, sight and luminosity create an experience and consciousness of place.
- The VMC design palette includes natural materials (wood, stone, plants) combined with innovative material technologies.

Sensory-rich landscapes create an experience of place



Build a Connected Network: Build a pedestrian and cycling-connected network and connect with private outdoor amenity spaces

- The parks and open space design philosophy is rooted in a neighbourhood green links system.
 Neighbourhoods will be connected to each other through a system of green links that are an arrangement of parks and pedestrian mews within the street network.
- Parks will be interconnected with private open spaces for pedestrian and cycling access.
- Landscape interventions and treatments will visually and physically stitch park blocks together. Examples include raised intersections, strongly defined pedestrian crossings, pedestrian and feature lighting, special paving, planting and wayfinding features integrated into the design of the park and street.
- Connect privately owned publicly-accessible open spaces with the public realm network. As the downtown develops over time, these spaces will form a network of downtown open spaces layered onto the public realm network. Typically smaller in scale than public parks, visible connections to public streets invite public access.
- The Loop is an iconic pedestrian and cycling path that weaves through the four precincts in the VMC. It responds to the desire for urban recreation, and to link together destinations, places and people in the VMC. The design of The Loop should have a recognizable and coherent identity, but also respond to the various contexts it passes through, from the high intensity mobility hub to naturalized open spaces. Enhanced tree planting and other design elements will create an unforgettable walking, jogging, or tourist experience.








Figure 4.5: The Loop (representation of potential route and destinations)

4.3 Classifications

Parks and open spaces within the VMC are categorized into the following classifications to outline their intended purpose, design guidelines, development targets and typical facility elements.

Classifications



Urban Parks



Neighbourhood Parks



Public Squares



Black Creek



Environmental Open Space

Urban Parks



The urban parks include two large east-west parks and the Millway Avenue promenade. They are large and interconnected spaces that offer a wide range of active and passive recreational opportunities. These urban parks are envisioned to become iconic civic gathering spaces for the Vaughan Metropolitan Centre.



Purpose

- Highly programmed outdoor spaces for urban recreation, activities, and events
- Platforms to build the cultural and social fabric of the downtown
- Collect, infiltrate, filter and harvest water
- Provide mature tree canopy

Targets

East - West Parks

- +3 hectares in size
- Within a 10 minute walk of the majority of surrounding community
- Gathering spaces for approximately 2,000 3,000 people
- 70% softscape / 30% hardscape
- Maximize the permeability of hardscape surfaces where possible
- Include water collection, filter and harvest measures
- Minimum 30% tree cover
- Strata parking under parks will significantly compromise the long term growth and survival of trees to their natural mature size. Therefore strata conditions are not appropriate under parkland where trees are intended to grow to their full maturity.
- Parkland landscape with strata should incorporate a minimum soil depth of 1.5 m. It may be determined during design that a greater soil depth than 1.5 m is required to ensure healthy tree growth.

Millway Avenue Promenade

- +1 hectares in size
- 20% softscape / 80% hardscape
- Soil volume for trees accommodated in structural soil cells below pavement

Design Guidelines

For East-West Parks and Millway Avenue Promenade

- Designed to frame view corridors
- Park features and facilities, such as child play, are integrated into park design
- Accommodates day-to-day uses and special events
- Includes flexible space for cultural programming and large gatherings
- Includes public art and temporary installations
- Ties into The Loop trail system for pedestrians and cyclists
- Provides linkages to transit facilities, community facilities and to the broader open space network
- Connected blocks and designed holistically along the length of the corridor
- Microclimatic design, including consideration of wind and sun/shadow
- High quality materials
- Consider water and electrical servicing needs
- Coordinated with private development
- Framed and animated by the surrounding architecture
- Year-round functionality



Typical Elements

East-West Parks

- A landscape gradient from cultured urban park to more naturalistic
- Large-scale event space (shade structure / performance area / stage / utilities)
- Spaces for passive relaxation, open lawn / green areas
- Open space for unstructured play
- Unique children's play opportunities
- Creatively designed series of distinct, scaled spaces
- Potential to incorporate vertical landform
- Significant water features
- Water infiltration / harvesting / cisterns
- Large scale canopy trees and ornamental planting
- Small scale commercial opportunities (cafes, vendors, kiosks, etc.)
- Signage and wayfinding
- · Pedestrian and cycling pathways
- Pedestrian amenities
- Feature lighting (LED)
- Short term bicycle parking at key locations
- Public access to washrooms
- Storage and maintenance facilities



Millway Avenue Promenade

- A well-lit, 24/7 pedestrian-first "urban spine" connected with the mobility hub
- Millway Avenue and the pedestrian promenade shall be designed as one space to utilize the full width and length of the corridor
- The success of the promenade will be dependent upon the quality of the built form edge with active, publicly accessible uses at grade including shops, restaurants, cafes and cultural and social destinations.
- Integrated design with active development edges
- Design to support social innovation creative initiatives, collaborations and entrepreneurship. May include commercial concessions (i.e. food kiosks/ open air cafes) and modular kiosks for entrepreneurs / design shows.
- Movement, light and materiality are envisioned to shape the architecture of the space
- Structured planting to define promenade edges and the north-south view corridor
- Year-round adaptability for seasonal festivals, events and landscape themes

- Wi-Fi capabilities
- Premium-level design and materials to support high volumes of pedestrian activity in four seasons:
 - 1. Iconic tall vertical lighting elements
 - 2. Accent lighting
 - 3. Distinctive and durable stone paving
 - 4. Unique seating that promotes social activity (i.e. long benches and platforms)
 - 5. Large scale planters
 - 6. Water feature(s)
 - 7. Bike parking
 - 8. Signage and wayfinding

TTC subway infrastructure is located both above and below ground within the Millway Avenue Promenade and will therefore need to be integrated into the design. Detailed design for transit square and the Millway Avenue Promenade, including tree planting, will be subject to TTC's Technical Review Process to protect the subway infrastructure with consideration of sufficient depth and waterproofing.





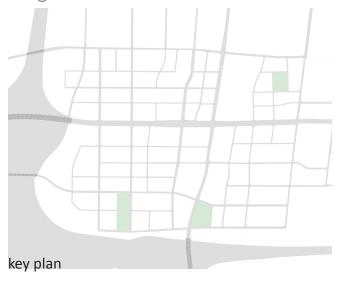
Figure 4.6: Rendering of Millway Pedestrian Promenade







Neighbourhood Parks



Neighbourhood parks are focal points for daily life within each neighbourhood.

Purpose

- Neighbourhood meeting and relaxation space
- Everyday child play
- Green space for aesthetics, clean air, micro-climate control
- Water management
- Contribute to biodiversity
- Active recreation

Targets

- 1+ hectare in size
- Within a 5 minute walk of all residences in each neighbourhood
- High visibility public frontage min. 3 sides
- Inclusion of L.I.D. measures
- +30% tree canopy
- 70% permeable surface

Design Guidelines

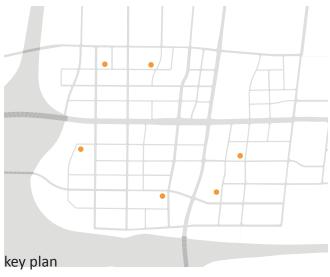
- Reflect character of adjacent neighbourhood precinct
- Provide connections to the bicycle and pedestrian networks and local community facilities
- Focus on local recreational needs, including multiuse active and passive recreation facilities
- Incorporate spaces for small community gatherings
- Integrate play value into park design; nontraditional playscapes
- Use plants as part of the play environment and passive recreation
- Durable and high quality materials

Typical Elements

- Junior and senior playground facilities
- Active recreational facilities and play courts
- Informal, flexible lawn space
- Comfortable seating areas
- Bicycle parking at park entrances
- Pockets of rain-gardens with full infiltration with reservoirs showcasing native plants
- Pedestrian lighting
- Durable materials to support high intensity usage
- Permanent, flexible use of park shelter to provide shade and accommodate group uses



Public Squares



Public squares are social spaces that may include either smaller neighbourhood-scale or larger VMC community-scale facilities, depending on their size and location.

Purpose

- High quality social space framed by urban development.
- Larger size squares: community gatherings, temporary markets etc.
- Smaller size squares: social space for daily life

Targets

- 0.2 less than 1 hectare in area
- Development frontage -50%
- Public frontage 50%
- Average width to be no less than 45 metres when using a 1 to 1 ratio, and no less than 32 metres when using a 2 to 1 ratio
- Maximize sunlight access (locate on south side of buildings)
- Durable materials for high volume pedestrian use

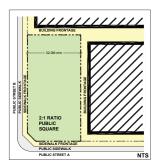
Design Guidelines

- Defined by active commercial edges at grade
- Strong interface with the adjacent public streets
- May be large or small scale urban spaces
- Multi-use programmable space
- Design for year-round use
- High quality materials and special features
- Consider water and electrical servicing needs

Typical Elements

- Potential commercial concessions (food kiosks/open air cafes) in the square or in adjacent uses
- Fountains/ water features
- Moveable seating
- Contemporary LED lighting
- Public art installations
- Contemporary formal planting strategy
- Wi-Fi capabilities











Black Creek



Black Creek will be revitalized to become a central landscape feature for the new downtown.

Purpose

- Major natural open space feature of the VMC
- Storm water management/ flood control
- Connect people to the water
- Urban amenity
- Biodiversity
- Microclimate control

Targets

- 60% tree cover in plantable areas
- Protection and enhancement of natural heritage features by maintaining existing high quality planting where possible

Design Guidelines

Create a distinctive landscape within the urban context that:

- Forms an important open space "natural spine" in the VMC and unique frontage opportunity for development
- Performs as a sustainable and resilient system (socially, economically, environmentally)
- Offers a gradient of experiences (urban to natural)
- Creates multi-layered spaces (biodiversity, ecological function, water management, urban interface, active, passive urban programme)
- Provides year round public amenity spaces and pedestrian and cycling linkages
- Demonstrates sustainable water management
- Is well integrated with the urban fabric with consideration of microclimate, active edges, connectivity, programme
- Includes a hierarchy of defined pedestrian connections and permeability (N/S and E/W), ensuring public access throughout the system
- Includes design elements that contribute to the branding of the VMC

Typical Elements

- Native and adaptive planting
- Pedestrian promenade/ boardwalk
- Pedestrian amenities and structures
- Strong pedestrian connections at street intersections
- · Spaces for gathering
- Sculpted landform (acoustic control and water management)
- Feature lighting
- Bicycle amenities
- Public art focused on the role of water in the urban landscape
- Way finding signage
- Interpretive signage for environmental education

Environmental Open Space



Environmental open spaces are primarily naturalized landscape areas that protect, renew, and enhance environmental features and functions, including the management of water and providing suitable habitats for plant and animal species.

Purpose

- Safeguard environmental functions
- A delineated edge and visual boundary
- Buffer (mitigation of noise and air pollution)
- · Accommodate storm water management facilities
- Biodiversity
- Passive recreation

Targets


- 60 % tree cover in plantable areas
- 98% permeable surface

Design Guidelines

- Naturalized planting / ecological communities
- Provide a visual separation and buffer between the VMC and Highways 400 and 407
- Stormwater management facilities designed as amenities within the landscape
- Manage and monitor soil and tree health
- Enhance natural heritage system and biodiversity
- High quality materials

Typical Elements

- Passive recreational facilities and amenities
- Bridges and trails
- Native plant species and landscaping that supports biodiversity and ecological functions of VMC connecting to the regional landscape
- Potential feature lighting
- Interpretive signage for environmental education
- · Wayfinding signage
- Potential tree planting and soil remediation demonstration site next to highways



4.4 Public - Private Network

Publicly-accessible private amenity spaces (courtyards, gardens, passageways, pocket parks, etc.) located on private development sites should be connected to the public realm network including the use of mid-block pedestrian linkages.

Purpose

- The finest layer of pedestrian network and smaller outdoor spaces to add interest and interaction at the community scale
- Smaller scale, more enclosed spaces that provide micro-climatic comfort
- Focus on passive recreational activities for local community and day-users all year round
- On-site water treatment and control to manage storm water at source

Design Guidelines

- Inviting and accessible to the public
- Prominent visual and physical access
- Site oriented and designed to create a comfortable microclimate
- Building frontage and uses should activate and engage the space

Typical Elements

- Partially enclosed by building facades
- Potential for water features to create ambient noise and a tranquil environment
- · Intimate spaces with seating
- Space for small public art installations
- Pedestrian scale lighting, seating areas and trees for shade
- Creative changes of elevation as a source of play or seating and incorporated into architectural / landscape elements

Public - Private Interface

The interface between private development sites and public parks and open spaces is an important design consideration. The transitional landscape treatments between private development sites and adjacent parks and open space is largely determined by the uses located at grade and within the podium levels of the development site.

- For residential land uses, protection of privacy is a priority and shall be addressed through design of appropriate setbacks and landscape architectural devises including tree planting, walls and grade changes adjacent within the property line adjacent to parks and open spaces. Soft buffers should be used for residential land uses adjacent to environmental open spaces, while a more urban buffer should be used for residential land uses adjacent to parks and squares. Fencing and gates may be used; however only in appropriate locations as determined by the City
- Buildings interfacing parks or open space should maximize outlook from balconies and windows
- Ensure that public-private interfaces and ground-level facades are designed to provide interest and high levels of amenity to the public realm

Land Use	Zones	Objective
Retail	Public / Semi-Public / Private	Animate
Office / Commercial	Public / Semi-Private / Private	Integrate
Residential	Public / Semi-Private (includes landscape buffer) / Private	Protection of Privacy

Table 4.1: Public / Private Interface Zones at Parks

^{*}Refer to the POPS (Privately Owned Public Space) guidelines that will be developed as part of the future VMC Urban Design Guidelines study.





Public - Private Interface (Retail at Public Square), London, England









Publicly Accessible Private Space, London, England

4.5 Design Guidelines

Parks - General Guidelines

Park Design

- Parks should be used as a primary organizing element within the urban fabric / development with respect to street and block layout, land use configuration and built form character
- Design spaces that encourage physical activity, wellness, and informal use to promote spontaneous play and recreation
- Distinctive landscape and built form elements should be located at view corridors across parks and terminating on parks
- Elements such as furnishings, public art, and water features should be located to visually enhance and animate the park and provide for pedestrian comfort and interest

Access and Connectivity

- Prominent visual and physical access:
 - 1. Urban and neighbourhood parks should have street frontage on at least three sides
 - 2. Locate parks at grade, connected to the public realm network
- Include pedestrian and cycling routes and connections with the street network
- Formalized paths within parks should connect to sidewalks and respond to pedestrian desire lines
- Accessible for all ages and abilities and subject to AODA criteria

Environmental Sustainability

- Design parks to be sustainable, including water management, planting, materials, and sustainable maintenance practices
- Showcase environmental stewardship initiatives in parks
- Design parks to deliver ecosystem goods and services
- Design parks for urban biodiversity

Adjacent Development

- Surrounding uses and built forms should address and orient to parks to enhance their animation and safety
- Development frontage on parks should provide animated uses and high levels of transparency for engaging with the park space
- Adjacent development should be massed and configured to minimize shadow and microclimatic impacts

Play Facilities

- Play facilities should be integral to the landscape design of the park
- Naturalized play facilities and non-traditional play structures should be used to convey the urban identity of the VMC

Water Features

- Water features should be incorporated into park design wherever possible to provide educational and interpretive opportunities
- Water features will provide on-site management of storm water, utilizing LID measures including bioswales, retention / detention ponds, underground storage tanks, etc.
- Utilize captured storm water for irrigation within the park or open space

Safety and Security

 Design concepts should establish surveillance and access management that reinforce Crime Prevention through Environmental Design (CPTED) principles

Parks - Furnishings and Materials

- Contemporary design expression
- Sustainable (environmental, economic, social)
- Use materials that are durable, high quality and mindful of future maintenance and operational requirements
- Use materials that reduce the heat island effect
- Furnishings and amenities for use in four seasons







5.0 Streetscape Design

- 5.1 Vision
- 5.2 VMC Relationship to City-Wide Strategy
- 5.3 Circulation Network
- 5.4 Streetscape Types
- 5.5 Road Classification Landscape Treatments
- 5.6 Intersections
- 5.7 Public Private Interface
- 5.8 Lighting Strategy
- 5.9 Design Palette
- 5.10 Highway 7 Streetscape Design

5.1 Vision

The streetscape design philosophy is rooted in place-making criteria related to the pedestrian, as opposed to vehicular function. Streetscapes can be defined by their context with criteria such as economic development, character, mobility, sociability and identity and further defined by their comfort, access, safety and amenities. This criteria directly affect the elements in a pedestrian's environment. When combining "place-defining" and "place-making" criteria, streetscape types emerge.

Over the length of a street, the type may change many times. These changes affect pedestrian, cyclist and vehicular patterns. For example, mixed-use commercial, technology / office and neighbourhood streetscapes will have greater pedestrian movement crossing the street at random locations as opposed to a transit intensification corridor street.

The streetscape concept for the VMC incorporates a number of special streets (see Figure 5.3) including Blue Streets which are a major structuring element of the overall VMC Streetscape and Open Space Plan Concept.



Figure 5.1: Rendering of Blue Street (Doughton Road)

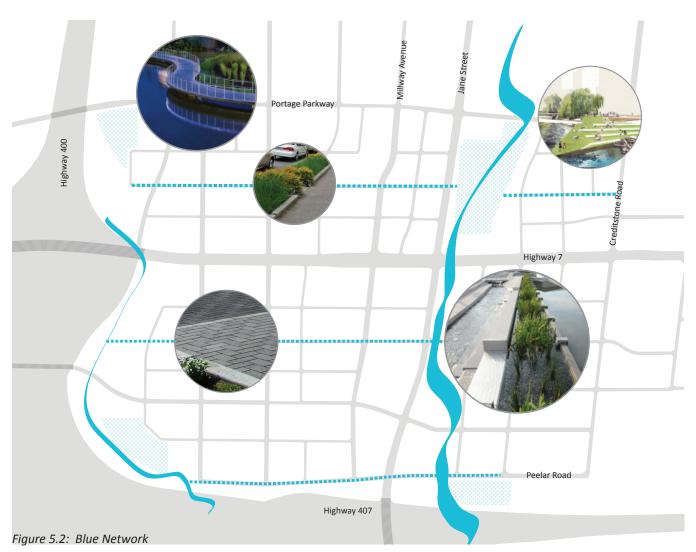
LEGEND Blue Street Stormwater Management Pond

Planning authorities should promote green infrastructure to complement infrastructure.

(PPS Policy 1.6.2)

Blue Streets

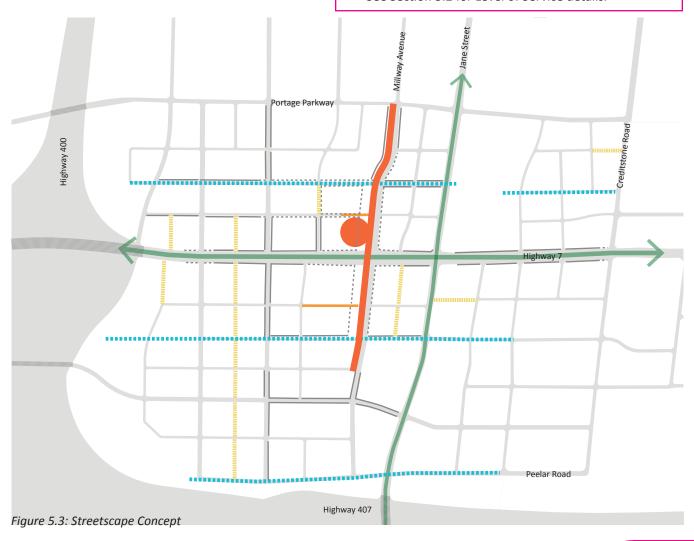
- Showcase LID and sustainability measures throughout the VMC
- LID measures on south sides of Blue Streets (adjacent to parkland), including a continuous linear stormwater feature and ecological community planting palette in a naturalistic style
- Silva cells on north sides of Blue Streets
- Permeable paving on Blue Streets in parking lanes



Primary Retail Street Flex Street Blue Street Green Street Mews Primary / Secondary Commercial Area - Retail Required Secondary Commercial Area - Retail Permitted TTC Station

Level of Service

- Streetscape level of service is determined by criteria outlined in the Vaughan City-wide Streetscape Implementation Manual and Financial Strategy.
- Blue streets, green streets, flex streets, mews and secondary commercial areas warrant an Enhanced level of service.
- Millway Avenue's significance as an economic generator and civic / cultural importance make it the only Premium level of service streetscape in VMC.
- All other streets are to be considered a Standard Urban level of service.
- See Section 5.2 for Level of Service details.



105

5.2 VMC Relationship to City-wide Strategy

Streetscape design within the VMC should be guided by both the Vaughan Metropolitan Centre Streetscape and Open Space Plan and the Vaughan City-wide Streetscape Implementation Manual and Financial Strategy (City-wide Strategy) together.

The City-wide Strategy is an overarching document meant to support urban intensification projects and heritage conservation districts across Vaughan. It provides a framework to support active transportation, provide and maintain a consistent quality of design, design appropriate streetscapes to context, support city building, and inform budgeting and financial resources.

The Vaughan Metropolitan Centre Streetscape and Open Space Plan adds additional layers of design to the structuring framework provided by the Citywide Strategy.

The base design framework of the City-wide Strategy takes into account considerations of context, design and cost and includes the structuring elements of the streetscape:

- Road Classification
- Streetscape Type
- Level of Service

Streetscape Structuring Elements

Road Classification and Streetscape Type

The road classification and streetscape types deal with the context and character of the streetscape. Both elements are crucial to ensure the appropriate design for the streetscape context and are further described in Sections 5.4 and 5.5. As the new downtown of Vaughan, there will be a great deal of density and assortment of roadway and land uses which will utilize all of the different road classifications and streetscape types outlined in the City-wide Strategy document.



Figure 5.4: Streetscape Structuring Elements

Level of Service

The level of service concept will be applicable to all intensification projects and heritage conservation districts in Vaughan, including the Vaughan Metropolitan Centre. The level of service concept helps guide designers which streetscape components are appropriate and eligible for the streetscape design by establishing a level of service for each block along a street. There are three urban levels of service:

- Standard Urban
- Enhanced
- Premium

The Standard Urban level of service is the minimum service level of streetscape design in urban areas. While it is pleasant and addresses urban concerns, it does not address the design needs of special streets. The Standard Urban level of service has the least amount of design versatility and is the typical level of service assigned to streets unless otherwise specified.

Enhanced and Premium streetscapes are assigned to special streets which meet certain criteria (see the City-wide Strategy document for full details). While Enhanced streets capes accommodate streets with special functions, Premium streetscapes are best described as iconic streetscapes which exhibit designs that can be described as timeless. They are uniquely memorable, significant and have the greatest design versatility.

Enhanced level of service streets in the Vaughan Metropolitan Centre will have functions related to:

- Retail
- Cultural / Entertainment
- Higher Order Transit
- Heritage
- Environmental
- Pedestrian Priority

Premium level of service streets in the Vaughan Metropolitan Centre must be either:

- A significant Economic Generator, or
- A significant Civic / Cultural Importance

Figure 5.3 identifies the special streets in the Vaughan Metropolitan Centre which meet the criteria for Enhanced and Premium level of service. Refer to the City-wide Strategy for further explanation on the level of service criteria.

Streetscape Components

The special character of the Vaughan Metropolitan Centre necessitates that it strike a unique character and design component palette, but must still work within the framework of the level of service concept. Section 5.9 outlines the Vaughan Metropolitan Centre design palette for specified streets. Refer to the Streetscape Component Selection Matrix in the Vaughan Citywide Streetscape Implementation Manual for streetscape components eligible for use within each levels of service.

5.3 Circulation Network

Streets should encourage walking and social interaction; public open spaces should be accessible and inviting.

(3.10 VMC Secondary Plan)

Pedestrian Experience

The pedestrian network is a combination of several layers of pedestrian priority spaces forming an interconnected system of unique pedestrian episodes within which to experience the VMC. The pedestrian experience starts with the mobility hub, the primary node and key urban experience node in the VMC, where the subway, regional bus transit and VivaNext stations are located. This node acts as a major pedestrian destination which is a highly social urban environment centered on the intersection of Millway Avenue and Highway 7.

Pedestrian Priority Zones

The Streetscape and Open Space Plan for the VMC supports the policies identified in the VMC Secondary Plan related to the inclusion of **Pedestrian Priority Zones** (PPZ). These include areas surrounding the subway station, VivaNext stations, schools, community centres and cultural facilities, civic and neighbourhood parks and retail / entertainment oriented streets. A number of key design guidelines have been considered in the development of the Streetscape and Open Space Plan.

These policies will be achieved through the maximization of boulevard space on all streets within the VMC to ensure pedestrian comfort particularly within these zones, the introduction of "flexible" streets where the vehicles and pedestrians intermix and share the space, as well as creating pedestrian focal points at key intersections within the streetscapes and the publicly-accessible private realm.

Pedestrian Priority Zone (PPZ) Guidelines

Key design guidelines and considerations for the PPZs include:

- Sidewalks and areas for pedestrians are to be generous;
- Streets shall be designed for slower speeds and have on-street parking;
- Streetscapes shall include pedestrian amenities, signage and wayfinding elements;
- The area surrounding the subway station shall be treated as PPZ.



Figure 5.5: Block Plan

Establish a hierarchical, fine-grain grid network of streetscapes and pathways linked rationally to the larger road and open space system.

(3.6 VMC Secondary Plan)

Pedestrian-Focused Network

The public street network, including mews, local streets, collectors and arterials, is laid out in a grid pattern to maximize flexibility for a range of future development and redevelopment scenarios.

Streets in the Vaughan Metropolitan Centre are places of multi-modal movement, social, cultural and economic activities, and must be designed to promote a culture of walking and cycling. To be a sustainable city, the car must lose its priority and the pedestrian must be privileged.



All streets in the VMC shall be designed for the safety, comfort and convenience of cyclists.

(3.6 VMC Secondary Plan)

Regional and Local Connectivity

Connecting with the City-wide and Regional Cycle Plans, the cycling network for the VMC complements the pedestrian network and provides another way for residents and visitors to experience the VMC. To enrich pedestrian activity and the pedestrian network, the cycling network will make connections both regionally on roads and locally through the open space network on multi-use pathways, as part of the "Loop" system.

Metrolinx's Big Move strategies outline the need to provide access over major barriers and create seamless mobility between modes of transportation. The VMC cycling network contributes to those goals by providing cycle facilities for access over barriers such as Highway 400 and major streets with dedicated cycle tracks on Highway 7 and Jane Street. The dedicated cycle facilities also connect to major transit areas, such as the mobility hub zone and public open spaces to ensure multi-modal transit connections allowing seamless transition.

On-Road Facilities

The Streetscape and Open Space Plan for the VMC supports and promotes the introduction of best practices to integrate walking and cycling into road design such as scramble intersections, bike boxes, and signal prioritization, and incorporates

a number of cycling facilities into the overall framework in order to create a cohesive and permeable cycling network.

As stipulated in the VMC Secondary Plan (2010), Highway 7, Jane Street, Creditstone Road and all major collectors (with the exception of Applewood Road) shall include on-street bike lanes (flush with road pavement) between the curb and vehicular lanes. However, given the wide right-of-way along Jane Street, the bicycle lane is recommended to be shifted into the boulevard, separated from both traffic and the pedestrian clearway with planting zones. Applemill Road shall also have dedicated on-street cycle facilities. These facilities are recommended to be raised cycle facilities (cycle track) 1.5 metres wide, separated from traffic with a 0.5 metre mountable curb.

Off-Road Facilities

Major parks and open space shall include multiuse recreational trails linked to the street network to further enhance cyclist connectivity within the VMC. This will be incorporated with the "Loop" system. These pathways will be located in the East-West Parks, the Black Creek corridor and the Environmental Open Space area.

Recommended Amenities

- Bike lock-up facilities at public destinations (i.e. parks, schools, community centres)
- Sheltered bike lock-ups at subway station entrances
- Bike-share rental program (Pilot project) to promote active transportation, key destinations and attractions

CYCLE FACILITIES (on-road)

Cycle Track

Bicycle Lane

Signed Route

CYCLE FACILITIES (off road)

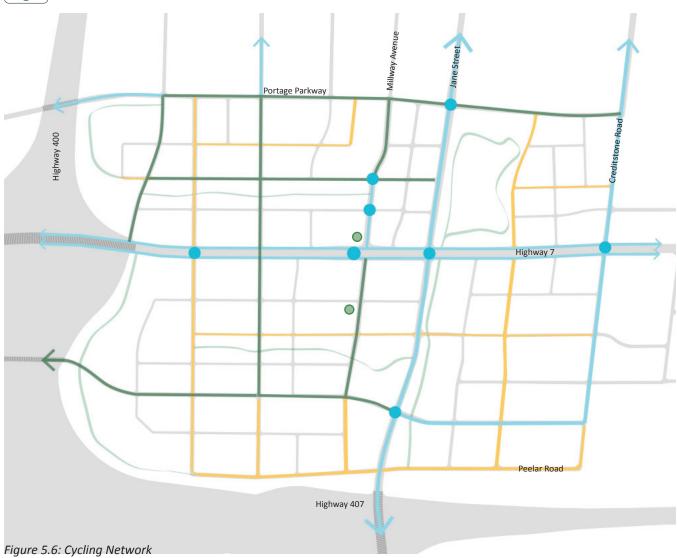
Multi-use Pathway (potential)

Rapidway Stations

Long Term Cycling Facility

The primary consideration for enhancements to the street network are to support transit and rapid transit, cycling, walking and other alternatives to automobile use.

(City of Vaughan Official Plan, Street Construction, Improvements and Maintenance 4.2.1.29)



Transit facilities should be inviting, comfortable and integrated as seamlessly as possible with the overall network of streets and open spaces.

(3.5 VMC Secondary Plan)

Anchor Mobility Hub

The Vaughan Metropolitan Centre is an Anchor Mobility Hub in the GTHA, planned to integrate subway, regional rapid transit and local bus service. As an Anchor Hub, the VMC has the potential to transform the regional urban structure and act as an anchor within the regional transportation system.

The Primary, Secondary and Tertiary Mobility Hub Zones extend 250m, 500m, 800m from the subway station, encompassing all of the VMC.

In accordance with the Big Move, to build a community that is pedestrian, cycling and transit supportive, priority must be given to transit, pedestrian and bicycle access over all other modes.

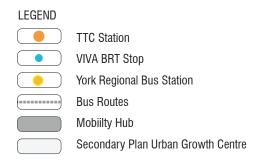
Bus Routes

Highway 7 and Jane Street are designated in the Official Plan as Regional Rapid Transit Corridors; they will have dedicated bus rapid transit lanes. There are also a number of local bus routes within the VMC, as illustrated on Figure 5.7.

All neighbourhoods are within a 10 minute walk of the subway and most are within a 5 minute walk of a transit stop



Rendering © TTC and TYSSE





5.4 Streetscape Types

Streetscape types describe the character of the streetscape as experienced by the pedestrian and their hierarchies cannot be looked at in isolation. In addition to the place a streetscape has in a hierarchy of streets, there is a type associated with context, character, adjacent land use and buildings, and the function of the street.

The streetscape types that will be incorporated into the Streetscape Network for the VMC include those identified below. The following pages provide a breakdown of each type, including a description, typical adjacent land use, and the expression of each.

For details related to level of service and quality of materials for each streetscape type refer to the Vaughan City-Wide Streetscape Implementation Manual.



Mixed-Use Commercial



Transit
Intensification
Corridor



Technology / Office



Neighbourhood

Mixed-Use Commercial





Description

Mixed-Use Commercial represents the most active and diverse of the streetscape types, applicable in most urban scenarios. This streetscape type accommodates high pedestrian, bicycle and transit levels including zones which require specific interaction between the roadway and boulevard, such as passenger pick-up/drop-off areas.

Typical Land Use

- Mixed-Use
- High Intensity Retail / Commercial
- High Density Residential
- Restaurants and Sidewalk Cafes
- Cultural and Entertainment
- Institutional
- Pick-Up / Drop-Off
- Mews
- Parks and Public Spaces

Expression

- Special pedestrian crossings
- Large pedestrian clearway to accommodate high volumes of pedestrian traffic
- Activity from adjacent land use encouraged to spill onto pedestrian boulevard
- Pedestrian and cycle amenities
- Street trees in continuous trench tree planters, covered by concrete

Transit Intensification Corridor





Description

Transit Intensification Corridor streetscape types typically occur along Regional roads running through urban intensification areas. These roads serve as regional connections between urban intensification centres for vehicular traffic. Right-of-ways are typically larger along Transit Intensification Corridor streetscapes and require additional design amenities to protect pedestrians from vehicular traffic, vehicular noise and other micro-climate considerations.

Typical Land Use

- Retail / Commercial / Office
- Mixed-Use
- High Density Residential
- Parks & Public Spaces
- Mews

Expression

- Special pedestrian crossings (specialty and tactile paving)
- Larger pedestrian clearways with special paving patterns to accommodate pedestrian traffic
- Pedestrian amenities (benches, waste receptacles, bicycle racks, pedestrian lighting)

Technology / Office





Description

Technology/Office streetscape types occur in urban employment areas fronting office, technology and commercial land uses. Low to medium pedestrian activity and traffic will occur on Technology/Office streetscapes. Commercial truck traffic may be diverted along these streetscapes in urban intensification areas requiring provisions to deal with noise, water and air pollution.

Typical Land Use

- Commercial / Office
- Low Intensity Retail
- Employment
- Parks and Public Spaces
- Mews
- Convention Centre / Hotel
- Institutional

Expression

- Some separation between the public and private realm through landscape and / or architectural definition
- Lay-by parking and short-term parking zones

Neighbourhood





Description

Neighbouhood streetscape types primarily front urban medium density residential land uses, parks and heritage areas. These streetscapes support local pedestrian activity including children playing and community socializing and are designed to promote walkability. The design focus occurs at the transition between the frontage zone and either the private property or public park. While residential streets will provide a semi-public / private transition across the right-of-way, parks will provide seamless transition between the pedestrian boulevard and the public park.

Typical Land Use

- Residential
- Local Retail
- Institutional
- Parks & Public Spaces
- Mews

Expression

- Some separation between the public and private realm through landscape and / or architectural definition
- Street trees in continuous trench tree planters, covered by concrete or turf grass

VMC Streetscape Types Summary Matrix

Road Classification	Streetscape Types				Applicable Streets
per Secondary Plan Street Network	Transit Intensification Corridor	Mixed Use Commercial	Neighbourhood	Office / Technology	
Major Arterials	~				 Jane Street Highway 7
Minor Arterials				~	Creditstone Road
Major Collectors		~	~	~	 Portage Parkway Interchange Way Edgeley Boulevard (Portage Parkway to Interchange Way) Applewood Road
Special Collectors		>	~	~	Millway Avenue
Minor Collectors		>	~	~	 Applemill Road Maplecrete Road Peelar Road Barnes Road Doughton Road Commerce Street (south of Applemill Road) Millway Avenue (south of Interchange Way) Edgeley Boulevard (south of Interchange Way)
Local Streets		>	•	•	 Vaughan Street Freshway Drive McLeary Court Buttermill Avenue Applemill Road (Applewood to NW stormwater management pond) Commerce Street (north of Applemill Road) New local streets as per VMC Secondary Plan
Mews		~	~	~	Mews as per VMC Secondary Plan

Table 5.1: VMC Streetscape Types Summary Matrix

5.5 Road Classification Landscape Treatments

A hierarchy of interconnected arterial, collector and local streets will disperse traffic and help ensure it moves to, through and around the VMC without having an adverse impact on land uses.

(3.6 VMC Secondary Plan)

The street provides connection between the public and private realm, transportation for people and goods, access to private space and access to and continuity with public space.

Road Classification

As introduced in Section 5.2, road classifications are important in determining the appropriate design response for a streetscape and its context. Road classification, in combination with the streetscape type, define streets in a high level planning and land use context.

Edgeley Boulevard and Jane Street are north-south arterials, and provide key linkages within the VMC and beyond.

Millway Avenue is also a key north-south arterial linkage but is unique in that it is a key shopping street and pedestrian promenade. Millway Avenue is therefore not only a linkage but also a node and destination.

The Urban Mews are tertiary streets that can accommodate vehicles but are also allowed to be pedestrian-only streets. Where allowed, vehicular and pedestrian movement on these mews will be very "intertwined".

Local roads are intended to provide an on-street service function and act as local neighbourhood hubs, providing a greater level of porosity to the overall grid system.

Context Sensitive Streets

The streets within the VMC will follow the York Region Great Streets "Urban Centre" typology model and shall accommodate a wide range of users, including pedestrians, cyclists, transit passengers and drivers of vehicles. Transitions are needed from the reality of today to the full build-out of the VMC. Current engineering standards are vehicular-centric meaning greater effort will be required in planning and design to balance all modes of traffic on the street to design a walkable city, which is fundamental to creating a successful urban experience in both the short and long term.



Major Arterial



Description / Purpose

- Connects major centres of activity with highest transit and traffic volumes
- Green streets with double rows of trees in boulevard for pedestrian comfort
- Apply the York Region Great Streets "Urban Centre" typology, which includes:
 - a) Transit priority, active transportation priority, vehicular movement
 - b) Interrupted flow by passive traffic calming and signals

Highway 7*

- Part of the VMC Mobility Hub
- Grand urban avenue that balances high order rapid transit and vehicular traffic with a pedestrian-friendly street
- Provides attractive setting for residential and commercial development
- Green Infrastructure: double row of street trees for pedestrian comfort, understorey planting in pedestrian boulevard, and planted medians
- * For further details on Highway 7 streetscape design refer to Section 5.10.

Jane Street

- A wide green corridor that runs along the revitalized Black Creek
- Strong green parkway design expression with large specimen trees and naturalized planting style
- Strong pedestrian and cycle routes with connections and look out points to Black Creek
- Potential for the provision of a shuttle bus between the VMC subway station and remote commuter Park-and-Ride facility located at Vaughan Mills or Canada's Wonderland
- Jane Street is a transit intensification corridor

Typical Elements



Figure 5.8: Jane Street at Black Creek (Typical Mid-block)

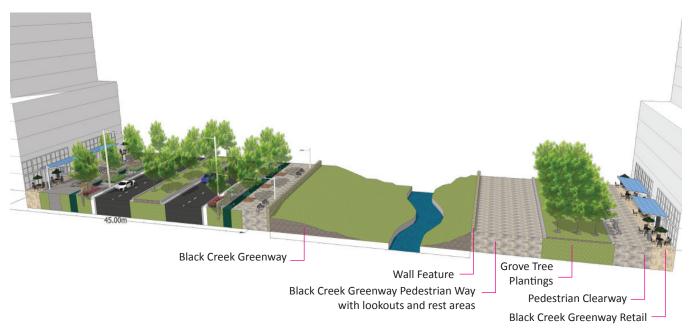


Figure 5.9: Jane Street at Black Creek with Greenway Pedestrian Way and Retail on East Side (Mid-block)



Figure 5.10: Highway 7 (Typical Mid-block)

Note:

Currently, the majority of heavy vehicular traffic passes directly through the VMC along Highway 7 or Jane Street. However, the future restriction of heavy vehicles on Highway 7 between Creditstone Road and Highway 400 can be largely supported by diverting traffic to Portage Parkway and Interchange Way / Colossus (VMC Transportation Plan).

Minor Arterial



Description / Purpose

- Major north-south street connection at the edge of the Vaughan Metropolitan Centre
- A transitional zone connecting the urban centre with surrounding employment lands
- Reinforced landscape edge for the VMC with a double row of large scale street trees, additional understorey planting and potential for topographic manipulation to mitigate traffic noise
- Apply elements to whole streetscape (both sides of street) to create a consistent look

Typical Elements

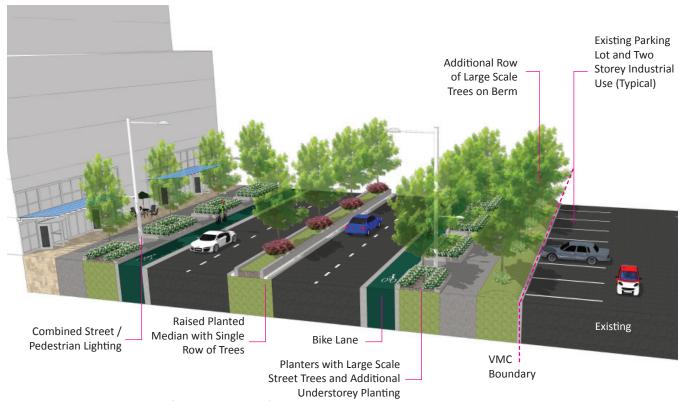
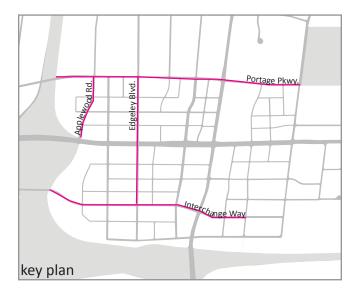


Figure 5.11: Creditstone Road (Typical Mid-block)

Major Collector



Typical Elements

Description / Purpose

- Penetrates neighbourhoods, collecting and distributing traffic between neighbourhoods and the arterial streets
- Provides access to commercial development and traffic circulation
- Accommodates school and park connections
- Portage Parkway is a transitional zone, connecting the green urban centre with adjacent existing employment lands
- Reinforced landscape edge for the VMC with a double row of large scale street trees, additional understorey planting and potential for topographic manipulation to mitigate traffic noise
- Apply elements to whole streetscape (both sides of street) to create a consistent look (Portage Parkway)
- Pedestrian priority zones between park blocks (Edgeley Boulevard)

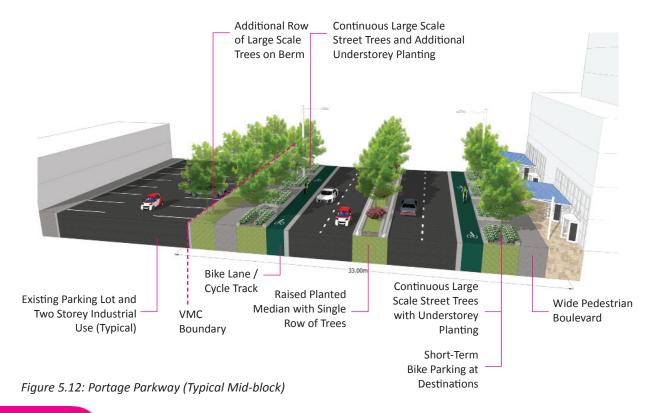






Figure 5.14: Major Collector at Park Interface (Typical Mid-block)

Special Collector



Description / Purpose

- The key cultural and social spine of the urban centre, with adjacent retail, commercial, high density residential, and public open spaces
- Mix of pedestrians, cyclists, transit and vehicles at the centre of the VMC mobility hub with a high level of pedestrian amenities to attract people in all four seasons
- Design of Millway Avenue should be coordinated with adjacent open spaces: transit square and the Millway Avenue Promenade
- On-street parking may be permitted south of Highway 7 to support commercial uses and provide a buffer between pedestrians and moving traffic
- Raised intersections south of Highway 7 to create a strong pedestrian connection between park blocks

Typical Elements



Figure 5.15: Millway Avenue at East-West Urban Park (south of Highway 7 Mid-block)

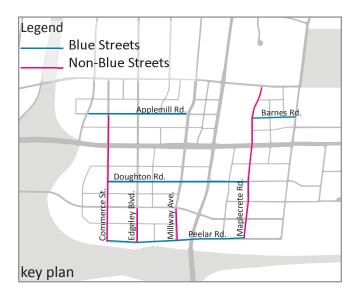


Figure 5.16: Millway Avenue Pedestrian Promenade (Typical Mid-block)



Figure 5.17: Millway Avenue south of Freshway Drive (Mid-block)

Minor Collector



Description / Purpose

- Medium scale street with slower traffic than the arterials and major collectors, accommodating retail, school and park connections
- Within neighbourhoods, collecting and distributing traffic between neighbourhoods and the arterial streets
- Provides land access and traffic circulation
- A main pedestrian entrance to the bus station will be located on Applemill Road
- For Blue Streets (Barnes Road, Applemill Road, Doughton Road, Peelar Road) the park and streets should be designed together

Typical Elements



Figure 5.18: Minor Collector with Retail (Typical Mid-block)

Blue Streets

- Showcase LID and sustainability measures throughout the VMC
- LID measures on south sides of Blue Streets (adjacent to parkland), including a continuous linear stormwater feature and ecological community planting palette in a naturalistic style
- Silva cells on north sides of Blue Streets
- Permeable paving on Blue Streets in parking lanes

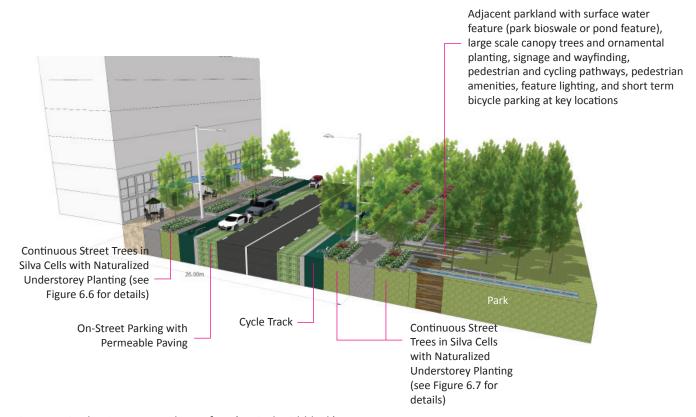
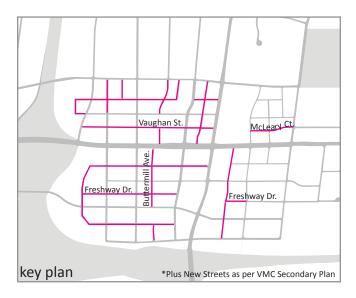


Figure 5.19: Blue Street at Park Interface (Typical Mid-block)

Local Street



Typical Elements

Description / Purpose

- Smaller scale local streets serving the neighbourhood
- Tighter urban spaces with high quality materials and relatively less soft landscape
- Pedestrian / social interaction zone (5.5 5.75 m)
- Provides pedestrian / cycling linkages to parks and open space system
- Pedestrian priority (raised roadway) between park blocks

Flexible Streets

- Considered in areas where there is heavy pedestrian demand (retail streets, parks)
- Rebalanced R.O.W. to remove the visual and functional dominance of vehicles and optimize the needs of all users (pedestrians, cyclists, and vehicles)
- Mixed space for heavy pedestrian traffic
- Continuous specialty paving across roadway indicates to vehicles to slow down and share the space

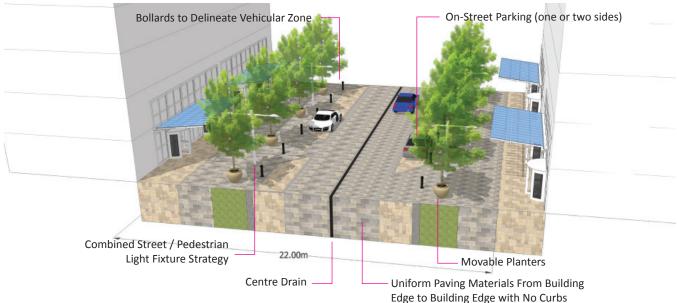


Figure 5.20: Flexible Street with Movable Planters (Typical Mid-block)



Figure 5.21: Local Street with Retail (Typical Mid-block)

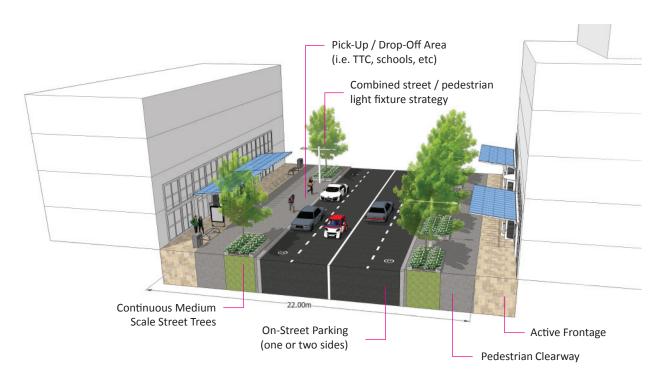


Figure 5.22: Local Street with Pick-Up / Drop-Off Area (Typical Mid-block)

Mews



Description / Purpose

- A small scale, pedestrian-oriented neighbourhood street that is primarily for pedestrian and cycle traffic but may also be designed as a vehicular laneway to accommodate vehicular traffic with short-term parking at key destinations
- Primary function is to provide access to the front of individual sites, and for pedestrian socialization rather than to serve through traffic
- Provides fine grain pedestrian connectivity to support walkable neighbourhoods
- Provides increased pedestrian connectivity to the parks and open space system and key destinations as part of a contiguous VMC Parks and Open Space network

Typical Elements



Figure 5.23: Mews (Typical Mid-block)

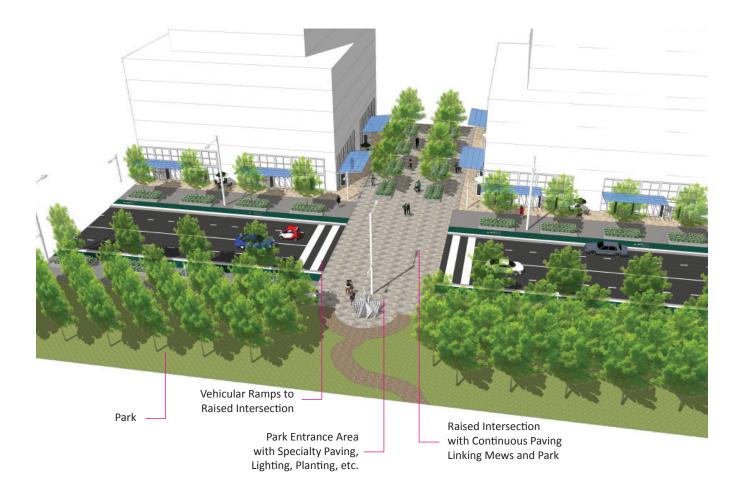


Figure 5.24: Mews at Intersection with Park (Typical Mid-block)

5.6 Intersections

In addition to streetscapes, there is a hierarchy of intersections. The treatment of each intersection typology is important as intersections act as the joints of the streetscape network connecting various different street types and classifications together. On a linear streetscape different modes of transportation remain mostly segregated from each other ensuring safety and comfort. However, at intersections multiple modes of transportation interact as they cross and change directions raising risks and affecting pedestrian comfort if not properly designed.

Intersections within the VMC are separated into major, minor and gateway intersections, where major intersections are located at key locations with a high degree of traffic, minor intersections are generally found on local streets with more local traffic, and gateway intersections are located at strategic locations where vehicles and pedestrians transition over a threshold into the VMC.

Sight triangles should be designed as a continuation of the urban streetscape and not left empty to minimize the sight triangle visual impact. Streetscape furniture, paving, landscape elements and public art elements are permitted within the sight triangle with certain provisions. Refer to York Region's Sight Triangle Design Manual for details.



Raised Intersection



Minor Intersection

Gateway

Description

Gateway intersections are major intersections with public / private space adjacent to the pedestrian corner treatment. Higher amounts of non-local traffic can be found in gateway intersections which provide the first and strongest streetscape indications of the VMC brand. The streetscape elements at gateway intersections will signal a change in place and identity.

The public / private space allows for greater design expression of identity change and prominent signage. Design of the public / private space should be complimentary to the pedestrian corner treatment with places to sit, bike parking, pedestrian and accent lighting, waste receptacles, shade and the VMC branding and identity.

Expression

- Integrate special architectural and lighting features into buildings located at these intersections
- Enhanced, high quality materials on the lower floor facades of the buildings surrounding the gateway intersections
- Enhanced site and landscape treatments including special paving, plant materials and landscape features
- Enhanced streetscape lighting of the intersections
- Special pedestrian paving on sidewalks, crosswalks and adjacent public and private spaces

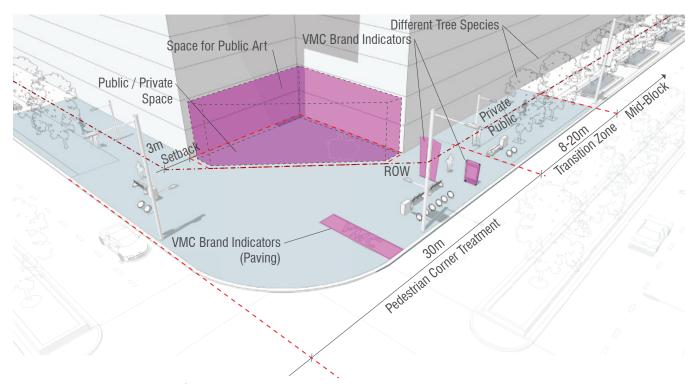


Figure 5.25: Corner Treatment for Gateway Intersections

Major Intersections

Description

Major intersections are separated into two sections: the pedestrian corner treatment and transition zone. The pedestrian corner treatment is large in major intersections to accommodate larger pedestrian traffic volumes waiting to cross the intersection. The transition zone sits between the pedestrian corner treatment and mid-block and acts as a visual indicator to pedestrians that care must be taken at the impending intersection.

Expression

- Pedestrian corner treatment to extend 30 m from intersection curb and consist of unit paving and accent design
- Transition zone to extend 8 to 20 m from the pedestrian corner treatment with similar unit paving along the pedestrian sidewalk
- Transition zone to have a different tree spacing rhythm from that of the mid-block, different planter design, and different yet complimentary paving design to that of the pedestrian corner treatment
- Mid-block zone to be 38 to 50 m from the intersection curb with typical mid-block design

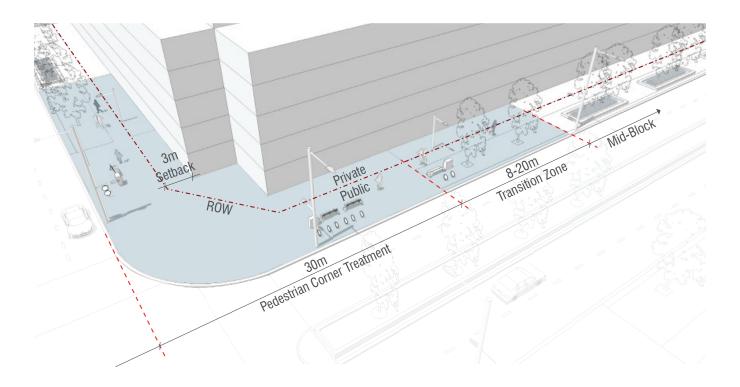


Figure 5.26: Corner Treatment for Major Intersections

Minor Intersections

Description

Minor intersections typically consist of only the pedestrian corner treatment adjacent to the midblock. The absence of the transition zone is due to lower vehicular and pedestrian traffic volumes. Design of the pedestrian corner treatment is unique to that of the mid-block to visually cue that safety precautions must be taken at the intersection crossing.

Expression

- Pedestrian corner treatment to extend 10 m from intersection curb and consist of unit paving and accent design
- There is no transition zone present in minor intersections
- Mid-block zone to start 10 m from the intersection curb with typical mid-block design

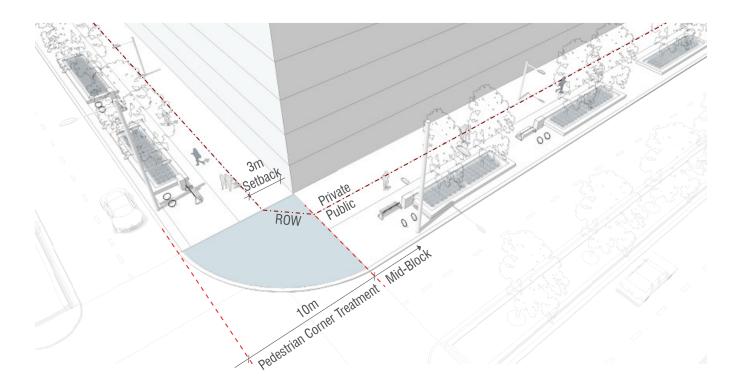


Figure 5.27: Corner Treatment for Minor Intersections

5.7 Public - Private Interface

The Public - Private Interface is the area immediately adjacent to the pedestrian clearway to the property line and in the case of streetscapes, often includes the setback area to the building face itself. This area can be utilized for building entrances, outdoor cafes, marketing display areas, and landscaped areas such as arrival courtyards. It is important to recognize the full streetscape space from building face to building face when considering the design of the public-private interface spaces.

A variety of land uses are proposed within the VMC, each with different frontage needs and requirements; therefore, this interface will become adaptable for all types of land use. Land uses may include at grade retail uses, residential uses, office and commercial uses, public spaces and subway entrances.

Key considerations include:

- Consideration for the full street and right-of-way when designing the interface zone will create more vibrant and comfortable streetscapes.
- Encourage active uses at ground level oriented towards and engaging with the street.
- For retail land uses, interaction and animation of the street is a priority, and shall be addressed through the use of building articulation, furnishings, landscape features, cafes and patios, ensuring a clear area for store entrances.
- Office and commercial land uses require seamless integration with the street, providing an area for people to move in and out of the pedestrian flow to easily enter and exit the building. Often, plazas and squares provide appropriate public-private interface spaces.
- For residential land uses, the protection of privacy is a priority, and shall be addressed through the design of appropriate setbacks and landscape architectural devises including arrival semi-private courtyards, walls, decorative fencing and gardens within the property line adjacent and to the public street rightof-way.

Land Use	Zones	Objective
Retail	Public / Semi-Public / Private	Animate
Office / Commercial	Public / Semi-Private / Private	Integrate
Residential	Public / Semi-Private (includes landscape buffer) / Private	Protection of Privacy

Table 5.2: Public / Private Interface Zones



Retail Semi-Public Interface



Office / Commercial Semi-Private Interface





Residential Semi-Private Interface


5.8 Lighting Strategy

Street lighting is important both from a functional as well as an aesthetic perspective. Lighting must create a special sense of place and embrace the spatial composition as far as the eye can see.

The lighting of the VMC must meet regional and Transportation Association of Canada (TAC) Guide for the Design of Roadway Lighting standards for public safety and to contribute to the quality of the surrounding night environment, whether it is on roads, walkways, buildings or in open spaces. Lighting is not required everywhere, but where it is required it must be done well.

For each of the typical roadway classifications, a lighting strategy(s) has been developed, as identified below.

The Traditional Strategy (Option A) has separate streetlights and separate or integrated pedestrian lights, while the Unified Strategy (Option B) emphasizes a strong discipline, organization and structure of lighting. This option reduces clutter along the streetscape, using one pole instead of two. Option B is provided as a variation for Minor Collector and Local Streets.



Minor Arterial

Street Lights

- Standard locations and heights
- 6-7 m high, 25-35 m on centre, alternate pattern
- Semi-cutoff with apparent night presence

Pedestrian Lights

- Aligned with street lights
- 4-5 m high, 10-14 m on-centre




Figure 5.28: Minor Arterial Lighting Strategy

Major Collector

Street Lights

- Standard locations and heights
- 6-7 m high, 25-35 m on centre, alternate pattern
- Semi-cutoff with apparent night presence

Pedestrian Lights

- Aligned with street lights
- 4-5 m high, 10-14 m on-centre

Figure 5.29: Major Collector Lighting Strategy

Special Collector

Street Lights

- Standard locations and heights
- 6-7 m high, 25-35 m on centre, alternate pattern
- Parallel / opposite pattern

Pedestrian Lights

- Aligned with street lights
- 4-5 m high, 10-14 m on-centre
- Parallel / opposite pattern




Figure 5.30: Special Collector Lighting Strategy

Minor Collector - Option A

Street Lights

- Standard locations and heights
- 6-7 m high, 25-35 m on centre, alternate pattern
- semi-cutoff with apparent night presence

Pedestrian Lights

- Aligned with street lights
- 4-5 m high, 10-14 m on-centre

Figure 5.31: Minor Collector Lighting Strategy - Option A

Minor Collector - Option B

Street / Pedestrian Lights

- Special urban character areas
- 4-5 m high, 10-14 m on-centre
- Parallel / opposite pattern
- Semi-cutoff with apparent night presence

Feature Lights at Corners

- Special design
- 8-10 m high at signalized crosswalks
- Strong night presence

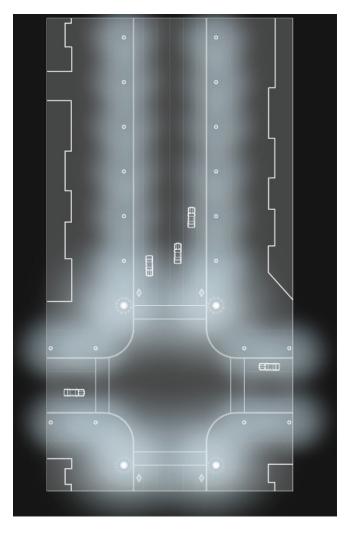


Figure 5.32: Minor Collector Lighting Strategy - Option B

Local Street - Option A

Street Lights

- Standard locations and heights
- 6-7 m high, 25-35 m on centre, alternate pattern
- semi-cutoff with apparent night presence

Pedestrian Lights

- Aligned with street lights
- 4-5 m high, 10-14 m on-centre

Local Street - Option B

Combined Street / Pedestrian Lights

- Special unified design
- 4-5 m high, 10-14 m on-centre
- semi-cutoff with apparent night presence
- Parallel / opposite pattern

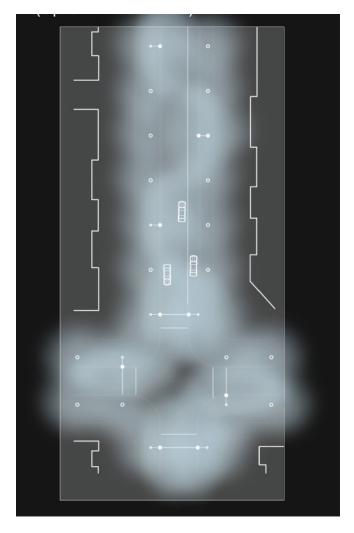


Figure 5.33: Local Street Lighting Strategy - Option A

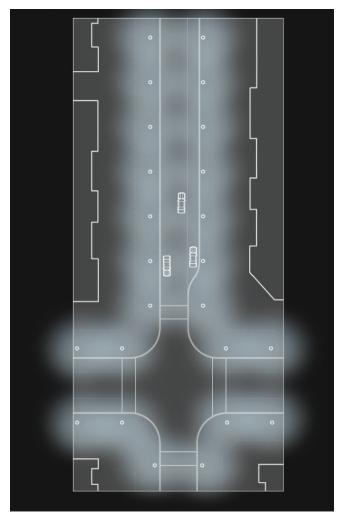


Figure 5.34: Local Street Lighting Strategy - Option B

Mews

Combined Street / Pedestrian Lights 4-5 m high, 10-14 m on-centre

- semi-cutoff with apparent night presence Single-sided placement

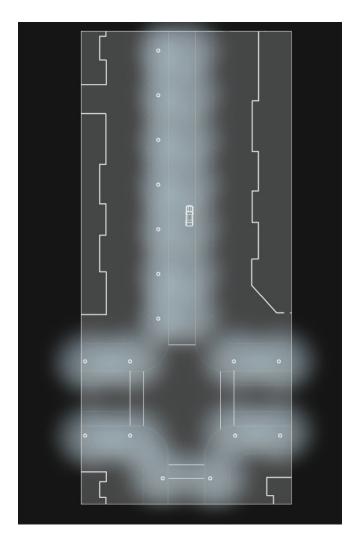


Figure 5.35: Mews Lighting Strategy

5.9 Design Palette

As described in Section 5.2, the City-wide Streetscape Implementation Manual identifies the streetscape design components for use with each level of service (Premium, Enhanced and Standard Urban). In order to reinforce the vision for the VMC as urban and vibrant, green and sustainable with mutually supportive implementation, a special streetscape design palette has been identified for use within the VMC; this will highlight its importance as Vaughan's urban downtown.

A recommended design palette for furnishings, lighting, planting and paving has been developed for use specifically within the VMC. While not all streets within the VMC are identified in the matrices, those streets with specialized components differing from those identified in the City-Wide Strategy have been highlighted. Figure 5.3 identifies the VMC streets with Enhanced and Premium levels of service. All other streets within the VMC will be Standard Urban level of service.

Highway 7

The Highway 7 streetscape within the VMC has been developed in conjunction with VivaNext and has its own unique urban character that differentiate it from other areas along Highway 7 and within the VMC itself.

Millway Avenue

Premium streetscapes are intended to offer the greatest design versatility, design quality and pedestrian amenity by offering the widest selection of components to use in a design. Premium streetscapes should be iconic and can be described as timeless in their quality and design. Within the VMC, Millway Avenue is the only streetscape with a Premium level of service. This pedestrian promenade is envisioned with components of a high design quality and contemporary feel. For example, the use of playful seating platforms, tall mast street lighting and feature pedestrian scale lighting will set Millway apart as a special exciting pedestrian experience.

Enhanced Streetscapes

The Enhanced level of service responds to areas with greater pedestrian traffic and a greater variety of activities within the streetscape offer a variety of pedestrian amenities such as street furniture, enhanced paving, ornamental planting, pedestrian and accent lighting, and LID measures.

Urban Mews

Urban Mews should be designed as pedestrian friendly creating unique pedestrian activity spaces for retail and recreation. This will create comfortable pedestrian connections with special design components such as movable planters, unique pedestrian and cycling amenities, and special paving treatments.

Standard Urban Streetscapes

The Standard Urban streetscapes offer the minimum urban service level and includes the least variety of components, such as standard concrete in the continuity strip, pedestrian clearway (2.0 m width), and frontage zone, and street trees.

Furnishings and Lighting Design Palette

	Highway 7	Millway Avenue	Enhanced Streets*	Urban Mews
Benches				
Bollards				
Bicycle Stands				
Trash / Recycling Receptacles	è	è	è	
Information Kiosks				
Street Lighting	Provided by VivaNext			
Pedestrian Lighting				
Feature Lighting				

Table 5.3: Furnishing and Lighting Design Palette

^{*} Enhanced Streetscapes include Applemill Road, Vaughan Street, Barnes Road, Doughton Road, Peelar Road, Edgeley Boulevard, and portions of Buttermill Avenue and Interchange Way

Planting and Paving Design Palette

	Highway 7	Millway Avenue	Enhanced Streets*	Urban Mews
Street Trees				
Trees in Median				
Continuous Planting Pit				
Structured Soil Cells				
Movable Planters / Tree Tubs				
Surface Treatment				
Corner Paving				
Specialty Paving				

Table 5.4: Planting and Paving Design Palette

^{*} Enhanced Streetscapes include Applemill Road, Vaughan Street, Barnes Road, Doughton Road, Peelar Road, Edgeley Boulevard, and portions of Buttermill Avenue and Interchange Way

5.10 Highway 7 Streetscape Design

An enhanced streetscape design for the VivaNext Highway 7 rapidway in the Vaughan Metropolitan Centre will create unique identity for the Vaughan Metropolitan Centre along the Regional Corridor.

Concept: A Green Avenue

The large scale of Highway 7 rapidway (54 m +/- R.O.W.) requires equally bold pedestrian and cycling infrastructure. The Avenue des Champs-Élysées, with its cinemas, cafés, luxury specialty shops and double row of clipped trees (Horse Chestnut and London Plane), serves as a scale study and design inspiration. In 1994, this famous Avenue was redesigned to convert the side traffic lanes into pedestrian zones. Cars now only occupy half the width of this grand avenue and the once 12 m wide sidewalks are now 24 m wide.

The most important landscape move along Highway 7 in the VMC is to introduce a double row of street trees along the length of the streetscape. These trees create a more human-scale space for pedestrians to inhabit within the boulevards, provide micro-climactic protection, noise buffering, and other ecosystem services. As an interim condition with above-ground hydro lines, these street trees are required to be smaller scale species, however the long term vision is to plant large scale canopy trees that will be more in scale with the street.

Maximize tree cover to:

- Create a human scale experience of the street
- Visually enhance the public realm with green
- Create a pleasant environment that will support primary retail uses located along the street
- Provide a more pleasant micro-climate for pedestrians (wind and shading)
- Reduce solar gain and storm water runoff

The streetscape enhancements incorporated into the VivaNext Highway 7 design are a unique paving pattern and the addition of pedestrian lighting.

The enhanced streetscape design integrates the north-south streets that intersect with Highway 7 for a unified public realm. Special streetscape treatments at public realm areas along Highway 7 will need to be funded as separate projects and must harmoniously link with the Highway 7 streetscape design. Special treatments may include signage, park heads, nodes and lookouts. The interface of Black Creek with Highway 7 and the intersection of Millway Avenue promenade with Highway 7 are two examples.

Design Opportunities

Boulevard

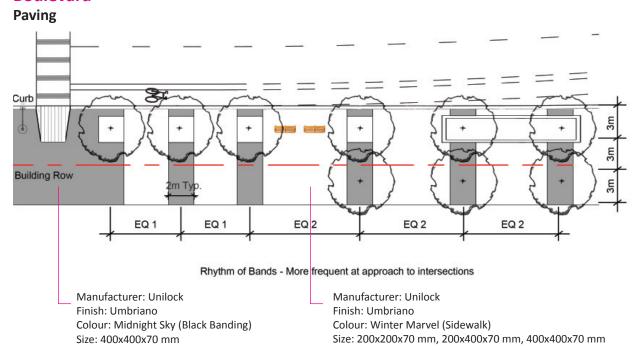


Figure 5.36: Paving Rhythm near Intersections

Street Trees - Double Row in R.O.W.

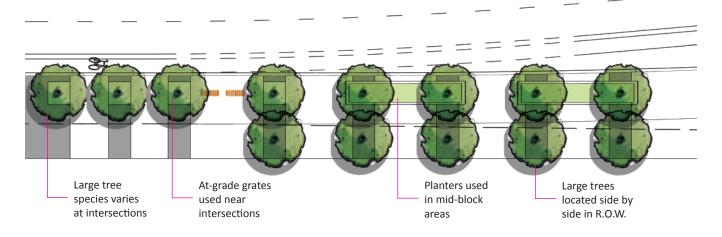


Figure 5.37: Double Row of Street Trees in R.O.W.

Street Trees - Double Row in Private Setback

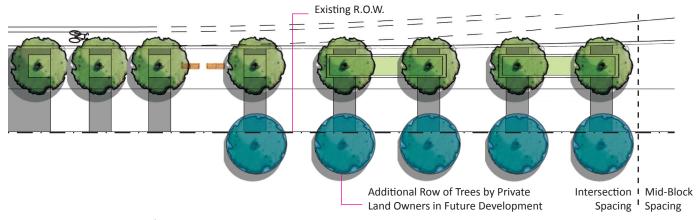


Figure 5.38: Double Row of Street Trees in Private Setback

Street Trees - Double Row Locations



Figure 5.39: One Additional Row of Trees in Existing R.O.W.

Figure 5.40: One Additional Row of Trees in Setback

Note: Location of additional row of trees according to specific site conditions / R.O.W. width

Median / Roadway

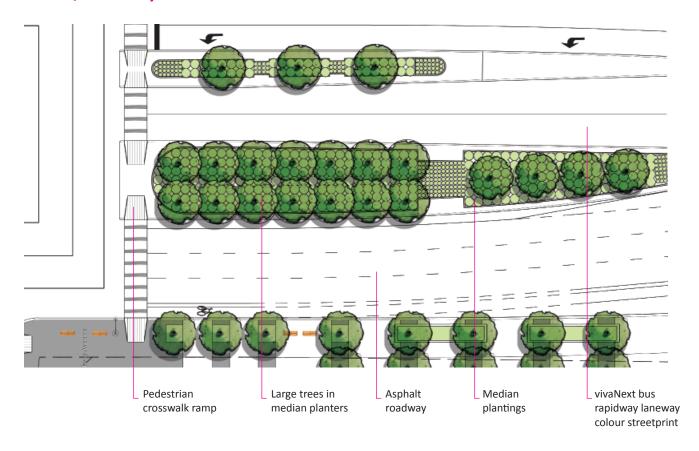


Figure 5.41: Median / Roadway Design Opportunities

Street and Pedestrian Lighting

- LED light source recommended.
- Pedestrian lights on pedestrian poles and streetlight poles - to be recognized and included to coincide with viva lighting layout.
- Pedestrian lighting on street poles alternate with pedestrian lighting on pedestrian poles.

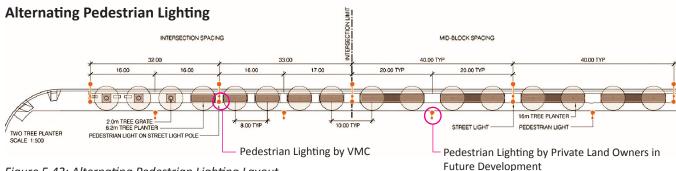
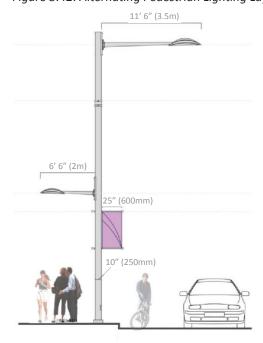
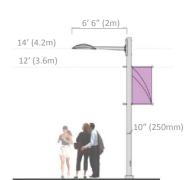


Figure 5.42: Alternating Pedestrian Lighting Layout



Streetlight to be provided by Viva. Additional pedestrian lighting to be provided by VMC.



Additional pedestrian lighting within R.O.W. and / or on private lands to be provided by private developer.

Overhead Hydro Poles / Wires

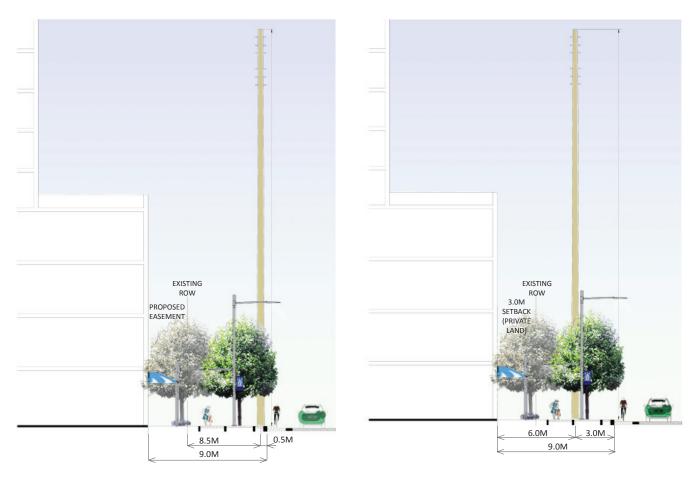


Figure 5.43: Typical Overhead Utility Locations

Figure 5.44: Hydro poles located 0.5m from curb - for roadways with speed of 60 kph and barrier curb

Underground Services

Typical Below-Grade Utility Locations

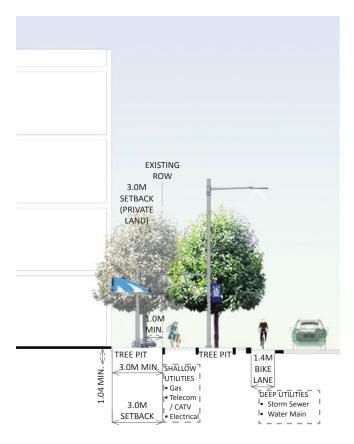


Figure 5.45: Shallow utilities located in proposed setback, based on 10m tree intervals (as per vivaNext design). Tree pit on private land only.

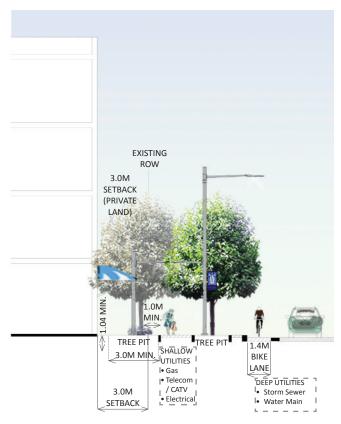


Figure 5.46: Shallow utilities located under sidewalk, based on 10m tree intervals (as per vivaNext design). Tree pit crossing public and private lands.

Operations and Maintenance

Division of Responsibilities




Figure 5.47: Division of Operations and Maintenance Responsibility

Design Demonstration Applications

Typical Cross Section

Highway 7 at Edgeley Boulevard

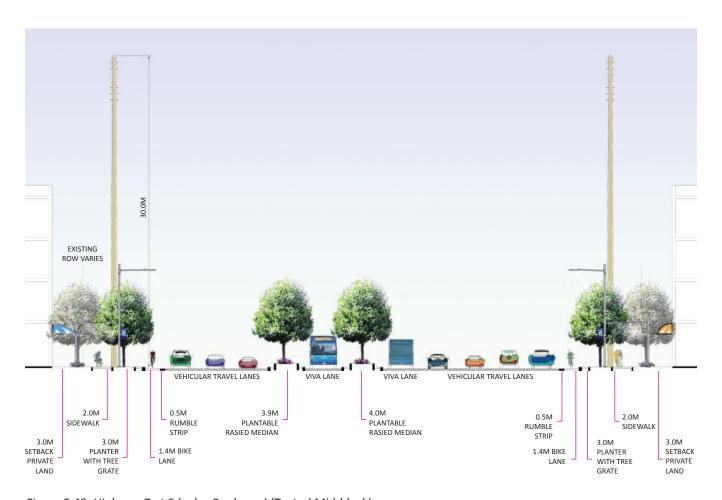


Figure 5.48: Highway 7 at Edgeley Boulevard (Typical Mid-block)

Typical Plan Areas

Highway 7 and Millway Avenue

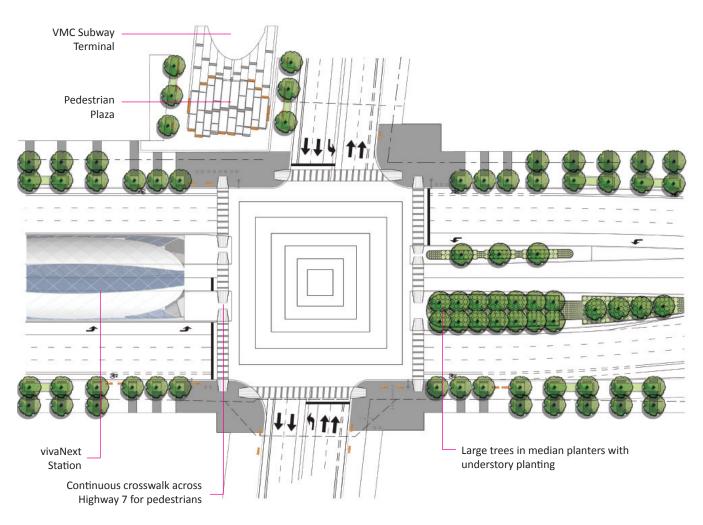


Figure 5.49: Main Intersection / Mobility Hub Demonstration Plan

Corner Treatment

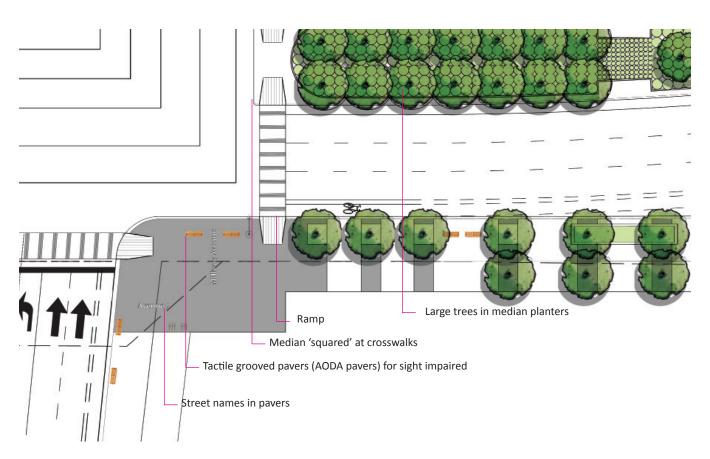


Figure 5.50: Typical Corner Treatment Demonstration Plan

Gateways

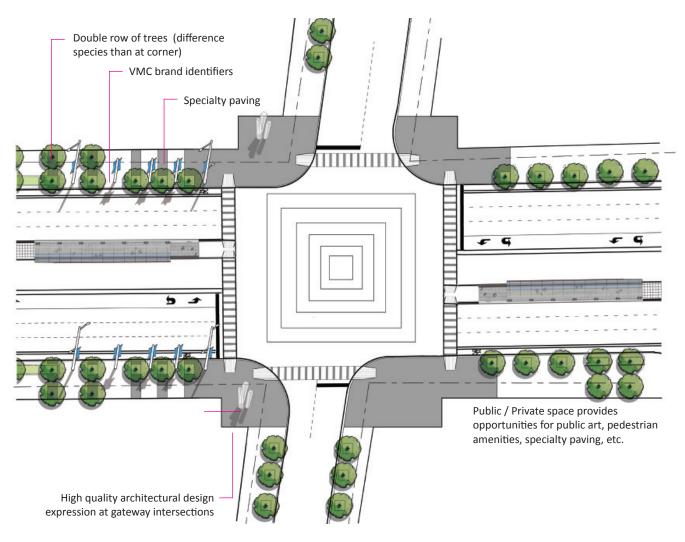
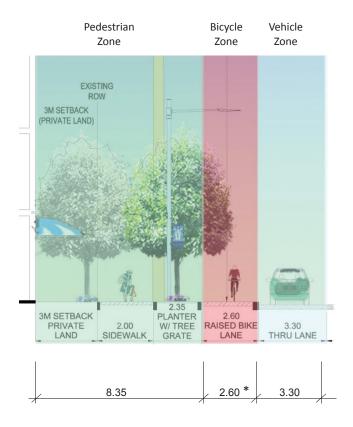


Figure 5.51: Gateway Demonstration Plan - Highway 7 and Creditstone Road

Alternative Cycling Proposal

Boulevard

Raised Bike Lane with Barrier Curb



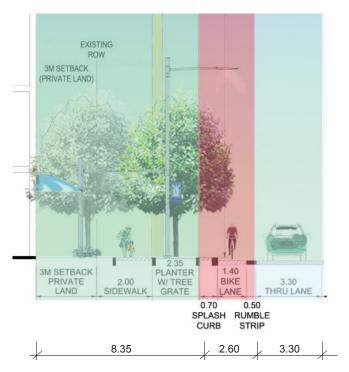


Figure 5.52: Raised Bike Lane with Barrier Curb

*Note: The desired width for a one way raised cycle tracks is 2.0m, with a 0.6 m splash pad between the curb and the raised cycle track differentiated by a material change.

Figure 5.53: Typical Bike Lane







Figure 5.54: Views of Highway 7 Boulevard

6.0 Design Guidelines

6.1 Public Realm Design Components

Furnishings

Planting

Surface Treatments

Lighting

Wayfinding + Community Identifiers

- 6.2 Public Art
- 6.3 Water
- 6.4 Community Gardens
- 6.5 Utilities

6.1 Public Realm Design Components

Ensure all development exhibits a high quality of urbanity, materials, and design... Buildings, streets and open spaces should be designed and built for permanence and elegance.

(3.10 VMC Secondary Plan)

Individual design components for streets, parks and open spaces are complementary to one another to create a cohesive, consistent, and high quality public realm. The key design components include:

- Furnishings
- Planting
- Surface treatments
- Lighting
- Wayfinding and community identifiers

Approach

- The VMC design components palette is contemporary in style and approach, embracing forward-looking innovation and sustainability (environmental, social and economic).
- The character of the VMC's design components palette is based upon good design, craftsmanship, and authenticity of materials. Natural materials, such as wood and natural stone are combined in the design matrix with leading-edge composite materials, recycled plastics, powder coated and stainless steel. Through this combination, the contemporary design palette for the VMC emerges.
- Temporary landscape installations in streetscapes, parks and open spaces are a recommended strategy to establish nodes of social activity during the buildout of the downtown. These landscape installations may include public realm design components that are moveable or less permanent in nature.
- The range of products in the design components matrix is streamlined to create a coherent public realm identity, to reduce clutter, and for ease of maintenance and operations (financial sustainability).
- Design components for public parks and open spaces will be determined on an individual project basis in order for each park to have its unique identity and to respond to its neighbourhood context.
- Enhanced and premium streets will contain higher levels of pedestrian amenities (design components) than standard urban streets, following the City-Wide Streetscape Implementation Manual.

Guidelines

- Provide generous furnishings and amenities to create a comfortable and enjoyable pedestrian and cycling experience for all ages and abilities.
- All design components should be of high quality contemporary design and materials.
- Each material should be authentic to its nature.
 Wood is wood. Recycled plastic does not need to try to look like wood.
- Group streetscape furnishings in clusters when advisable to reduce visual and physical clutter.
- Street furnishings should be coordinated to avoid conflict with building at-grade use, pedestrian clearway, planting, utilities, driveways and crossings.
- Furnishings should be comfortable and accessible for use throughout all four seasons.
- Furnishings should be durable products that are resistant to weathering and vandalism, and be easily replaceable.
- Site furnishings should be surfaced fixed with tamper-proof fixing systems.
- The selection of sustainable products and materials is recommended.
- For components containing wood, FSC Certified wood selections are recommended. The FSC label provides assurance that the raw materials in wood and paper products have come from sustainably managed forests where attention is given to ecological, social and economic aspects and biodiversity is effectively protected.



Streetscape Benches



Series of Bicycle Stands

Furnishings

Street furnishings will be used as unifying landscape elements throughout the Vaughan Metropolitan Centre to help establish a strong identity for the public realm. Streetscape furnishings shall be selected for functional and durable use, while being contemporary and elegant in style. A family of unified furnishings has been developed to be used strategically throughout the Vaughan Metropolitan Centre.

Seating

- Streetscape seating is provided within enhanced and premium level of service streetscapes, following the City-Wide Streetscape Implementation Manual.
- Seating is also encouraged to be located within the streetscape private frontage zone.
- Benches should be located along the street where people tend to gather or to provide rest points, usually at corner intersections, transit stops, midblock, and potentially extending public or publiclyaccessible open space into the streetscape.
- The actual locations of benches should be verified during the design phase.
- Benches should be at least 1.5 metres long in order to seat 2 strangers or 3 friends comfortably.
- Seating should be surfaced fixed with tamper-proof fixing systems.
- Freestanding or moveable seating may be included in gathering spaces for increased spatial flexibility or for temporary landscape installations.
- Seating should be durable and comfortable under the most extreme environmental conditions.
- Wood seating materials is recommended to be of FSC hardwoods and selections should be reviewed for cracking, availability colour and discolouration.
- No finish should be applied to exterior woods for lower maintenance requirements; exterior woods will weather to a warm, pewter grey.

Bicycle Parking

Bicycle Stand: A single vertical unit which can support either one or two-bicycles.

Bicycle Rack: A unit with multiple vertical elements to support several bicycles. A bicycle rack can be created by mounting several bicycle stands on a metal rail or platform.

- Bicycle stands / racks are provided within enhanced and premium level of service streetscapes, per the City-Wide Streetscape Implementation Manual.
- Bicycle stands / racks are also encouraged to be located within the streetscape private frontage zone.
- Convenient access to safe and visible bicycle parking will encourage bicycle use as a mode of transportation. Stands and racks should be located at nodes and key locations as appropriate, such as park entrances, outside schools, civic and community buildings, and along mixed-use commercial and transit intensification corridor streetscapes.
- They should be located as close as possible to building entrances without inhibiting pedestrian flows, and be clearly visible along major building approach lines.
- They should be located with adequate clearance around them, typically within the amenity zone.
- The material should be powder coated steel for durability.
- They should be installed on a hard surface and be held firmly in place with in-ground mount(s).
- Bicycle stands should support the bicycle upright by its frame in two places, and enable the bicycle frame and both wheels to be secured.
- The design of stands and racks should be space efficient, allowing many bicycles to be parked in a small area.
- If possible, locate stands and racks in a sheltered area to protect bicycles from the elements.

Bicycle Locker

Bicycle Locker: An enclosed and weather-protected locker or box in which a single bicycle can be placed and locked within. They are usually placed where numerous cyclists need parking for extended times. Bicycle lockers protect users and their bicycles from theft and vandalism.

- Bicycle lockers should be located at transit station entrances for all day protected storage.
- Bicycle lockers should be secured using a key, a combination code, or a coin or credit card operated lock.
- The design and material for lockers should be durable and be able to withstand regular use and intense weather conditions.
- The design should support the bicycle upright and prevent it from tipping over within the storage unit.
- Bicycle lockers should be placed to have adequate door clearance so there is no conflict with pedestrians or parked vehicles.
- Bicycle lockers should be located as close as possible to building entrances without inhibiting pedestrian flows, and be clearly visible along major building approach lines.

Bicycle Stations

Bicycle Station: A building or structure designed as a high capacity, secure, long-term bicycle parking facility.

- Bicycle stations should be considered in proximity to major transit hubs, educational campuses, and highdensity employment areas (i.e. near land uses that generate a very large number of trips)
- Bicycle stations may be standalone structures, either above ground or underground, or may be placed within another structure, such as an existing garage or building.
- Bicycle stations may offer additional facilities such as bicycle repairs. Such facilities may be developed in partnership with private sector development.

Waste and Recycling Receptacles

- Waste and recycling receptacles are provided within enhanced and premium level of service streetscapes, following the City-Wide Streetscape Implementation Manual.
- Receptacles should be two streams for waste and recycling.
- Receptacles should be durable and easy to use for people under the most extreme environmental conditions.
- Receptacles should have a front or rear hinged door for staff to unload waste and recycling without lifting, with interior bins easily washable.
- Receptacles should be weatherproof, including a top that prevents weather from entering the bins.
- The design, material, colour and graphics of receptacles should be vandal-proof against destruction and defacing.
- Solar powered compactor type models may be considered for future implementation.

Bollards

- Bollards should have a durable and vandal-resistant finish and a concealed mounting.
- Bollards are considered to be a design element, and as such, the selected design should positively contribute to the public realm environment.
- Removable or drop down bollards should be located where necessary for bus, emergency, or service functions.

Bus Shelters

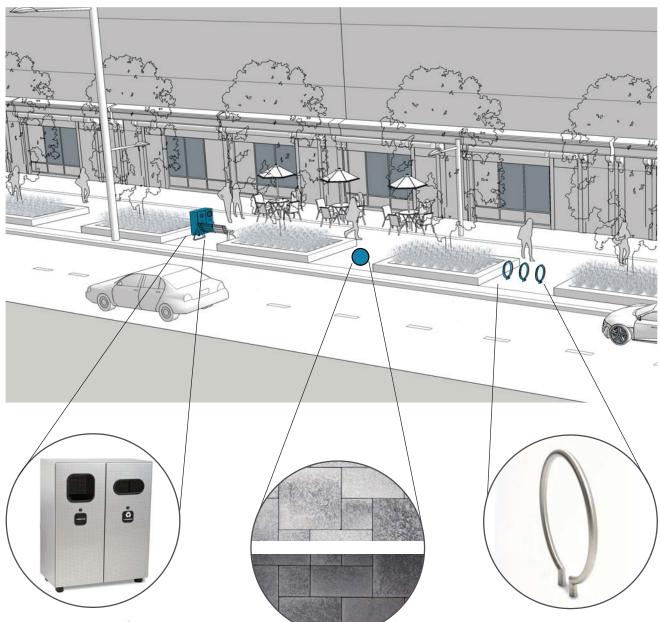
- All streetscape designs with transit facilities should be coordinated with York Region.
- Coordinate site designs including pedestrian circulation and building entrances to integrate seamlessly with bus shelters locations.
- Provide sufficient space for wheelchair circulation and easy access to transit vehicles.



Bicycle Station



Bollard with LED Light



Waste Receptacles

Manufacturer: Landscape Forms Style: Select Letter Receptacle (double unit, solid body,

perforated doors)

Material: Powdercoated Metal Colour: Silver (body, door), Black

trim ring, signage plate)

Paving

Specialty Paving Field Palette

Manufacturer: Unilock Series: Unbriano

Colour: Winter Marvel

Specialty Paving Accent Palette

Manufacturer: Unilock

Series: Unbriano Colour: Midnight Sky

Bike Racks

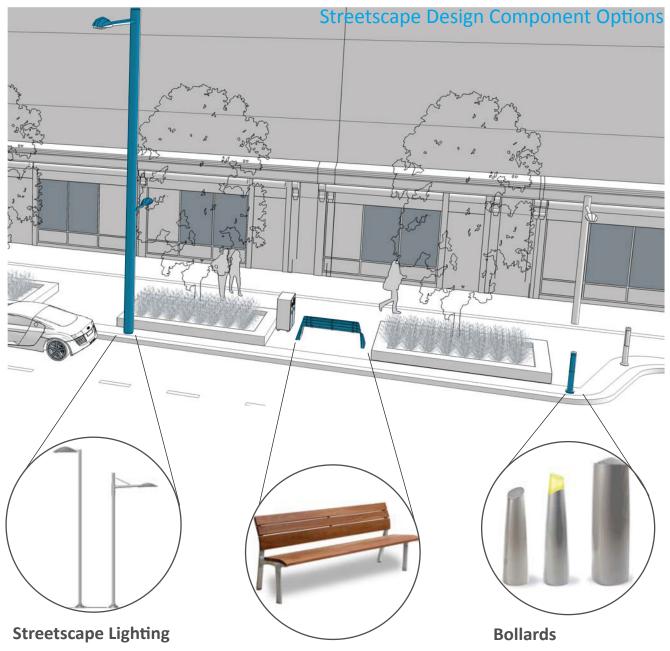
Manufacturer: Landscape

Forms

Style: Ring Bike Rack Material: Powdercoated

Metal

Colour: Silver



Manufacturer: Philips LUMEC Style: Capella - Straight Poles Material: Cast Aluminum

Colour: Silver

Streetscape Bench

Manufacturer: Landscape Forms Style: NeoRomantico Bench Material: Metal / Wood Colour: Aluminum Finish /

Jarah Wood

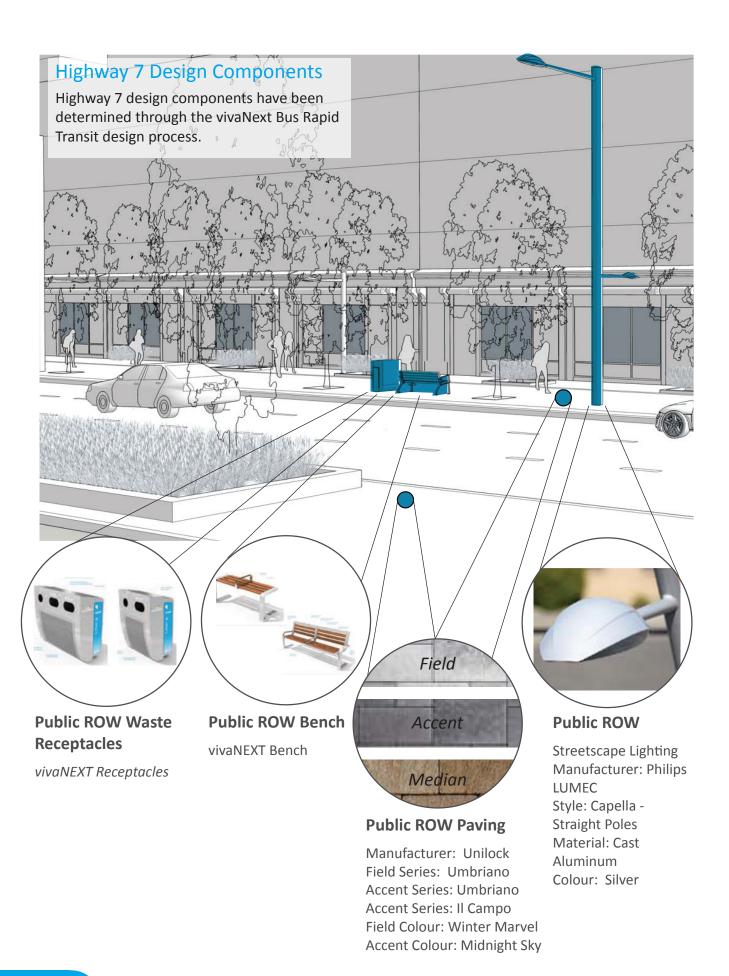
Manufacturer: Landscape

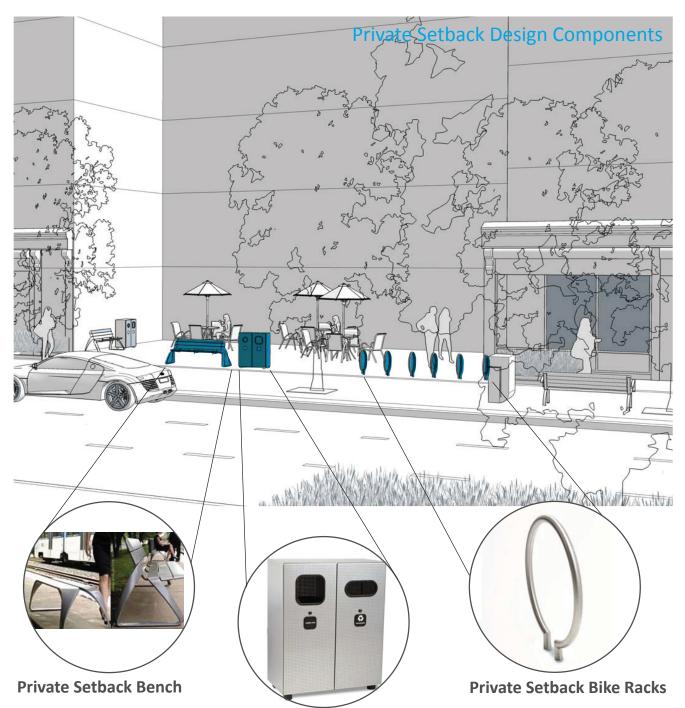
Forms

Style: Sentinal Bollard Materials: Powdercoated

Metal

Colour: Silver





Manufacturer: Landscape Forms Style: Rest Bench (backless or

backed style)

Material: Powdercoated Metal

Colour: Silver

Private Setback Waste Receptacles

Manufacturer: Landscape Forms Style: Select Letter Receptacle (double unit, solid body,

perforated doors)

Material: Powdercoated Metal Colour: Silver (body, door), Black

(trim ring, signage plate)

Manufacturer: Landscape Forms

Style: Ring Bike Rack

Material: Powdercoated Metal

Colour: Silver

Planting

Cities exist within nature, and nature should be prominent within cities...

(3.8 VMC Secondary Plan)

Approach

Contemporary

In the Vaughan Metropolitan Centre, an innovative and contemporary approach to urban planting will help achieve the sustainability goals and objectives of the VMC. Contemporary planting design involves the intersection of natural processes and ecological communities with human endeavours.

Green Infrastructure

Plants are part of the green infrastructure of the city to support city systems and ecological services. The urban forest includes any landscaping planted in the public right-of-way, including trees and understorey plantings. Trees and landscaping not only enhance the aesthetics of urban streets, but also make important contributions to the urban environment by reducing air pollution, sequestering carbon, ameliorating urban heat islands, contributing to wildlife habitat, and improving hydrologic conditions.

Landscape Character

Planting should reflect and enhance the essential character of the place. Drawing upon the Landscape Archetypes, the experience of urban nature connects people into to the larger

landscape matrix of the region. The public realm planting approach will reflect a unique character of place and celebrate seasonal changes.

Biodiversity

Biodiversity is key to achieving a healthy environment, strong community, and thriving economy in the Vaughan Metropolitan Centre.

Plant species selection should consider, where applicable, the following species of concern:

- Monarch Butterfly
- Northern Mockingbird
- American Kestrel
- Barn Swallow
- American Goldfinch
- Golden-winged Warbler
- · Canada Warbler
- Common Nighthawk
- Bobolink
- Eastern Meadowlark
- Chimney Swift

Key Planting Considerations

- Essential landscape character and experience
- Ecosystem services
- Green infrastructure functions including LID
- Biodiversity
- Seasonal change
- Microclimates
- Human health and wellness
- Resiliency in urban conditions
- Design for economical maintenance, including fewer resource inputs

Plant Species Selection

Regional Landscape Archetypes Plant Palettes

Parks and open spaces will draw upon the Landscape Archetype plant palettes inspiration. In applying an Archetype, such as The Meadow, the opportunity is to experiment with ecologically-based plant communities that are designed to be managed primarily by simple nonselective techniques applied to all the plants in a community. The adaptive and dynamic qualities of ecologically-based plant communities reinforce the programmatic desire for growth, change and adaptability in the Vaughan Metropolitan Centre. The selection of plants within a planting palette will be in response to context, design, and site conditions.

Streetscape Planting

Street trees and understory plants along streetscapes should reference the City of Vaughan Street Tree List for municipal streets and Regional

"We all strive for a higher standard of living... none of that counts unless we have a healthy, biodiverse environment."

Municipality of York Street Tree list for Regional roads. Street trees are species with a high tolerance for drought, heat and salt. Regional roads and higher traffic volume municipal streets present a challenging environment for street tree establishment and growth - Only a select group of hardy tree species establish and thrive in this environment.

To diversify the plant list, plants that are more salt and heat sensitive may be planted in more protected and low speed places such as in parks, environmental open spaces, public squares, local streets, and mews. On local streets, these species, even if they do receive some road salt during the year, will be exposed to less salt spray than plants near a higher speed road, which is typically salted more often than the smaller local streets.



Figure 6.1: Four-Storey Buildings with Small Trees (mature size 8m)

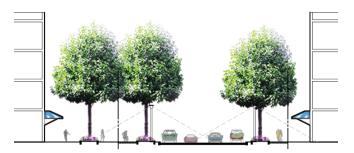


Figure 6.2: Four-Storey Buildings with Large Trees (mature size 17m)

Jon Grant, Chair of the Ontario Biodiversity Council





Trees, and street trees in particular, are intended to be a distinguishing visual element in the VMC's identity.

(4.4.7 VMC Secondary Plan)

Street Tree Lists

York Region's "Top Performing Street Tree Species" list represents species which have desirable characteristics and are tolerant of the harsh growing environment present along Regional roads. These species will form the majority of species planted within Regional road allowances. At a minimum, 75% of trees planted along Regional roads will come from the Region's top performing street tree species list. In road side locations where conditions are particularly harsh, up to 100% of species planted may come from the top performing street tree species list.

The Region has also developed a list of "Notable Street Tree Species for Select Planting Sites". This list represents species which have many desirable characteristics and tolerances, but are sensitive to specific environmental conditions (exposure to prevailing winds, de-icing salt etc.). Their use is limited to specific sites where the environmental conditions are ideal for their initial survival and long term performance. These species will form a minor component of species planted within Regional road allowances.

Refer to Appendix A and B for York Region's species lists.

Tree Species Diversity

The City of Vaughan provides the following guidelines for tree species diversity:

- No single species to represent more than 5% of the tree population
- No genus to represent more than 10 %; and,
- No family to represent more than 20%

Tree Size

Medium to large size trees are appropriate in scale for the VMC in response to the building heights set out in the Secondary Plan, and the substantial size of transportation/ transit infrastructure located within the VMC. Large trees with over-arching canopies are generally appropriate on wider streets and boulevards. Medium or large trees are appropriate on neighbourhood residential and mixed-use streets.

Small tree species are appropriate for narrower or smaller spaces, such as pocket squares, fore courts and mews to create a more intimate scale composition, or to supplement large and medium size trees. The Region requires the use of small tree species on Regional roads where conflicts with overhead hydro exist.

Overall, larger trees are recommended.

Planting Guidelines

General

- Select species according to specific growing conditions, biodiversity targets, and microclimates within the site.
- Retain existing large trees and incorporate them into the site design where possible.
- Provide street trees with the recommended soil volumes (at minimum) and maintain them to support their mature growth.
- Planting of trees on strata conditions should have a minimum soil depth of 1.5 m.
- The design of planting areas should consider including appropriate conditions for improved stormwater detention and infiltration. Consider LID and water-conserving irrigation systems to enhance plant survival and plant growth and to support sustainability.
- Use native and adaptive plant materials that require lower resource inputs. Any plant species selected should be adapted to soil and microclimactic conditions.
- Native plants and trees should be used when a native species is suited to the site and will serve the roles for which the planting is intended, such as areas of habitat value and stormwater plantings.
- Consideration should be given to the food value of different trees and plants to wildlife as certain species can play an important role as food plants for a number of birds and mammals living within the city.
- Use screen planting related to utilities, service and other functional facilities.
- Plant in accordance with CPTED guidelines for public safety.

Street Planting Guidelines

- Along high traffic volume streetscapes, planting may be used to separate and buffer vehicular traffic from the pedestrian clearway.
- Curb height and seat height planters may be located in areas with more space for planting.
- Planting design must consider the planned locations for street snow storage to protect plant health and longevity.
- Continuous trench planting with tree grates should be located in areas of high pedestrian activity, such as at key nodes, intersections and other urban areas. The specified net soil volume within these areas may be accommodated using a soil cell system that provides structured rooting space.
- Provide drainage for each planter.

Street Trees

- Tree spacing should create a continuous canopy and buffering effect between the roadway and sidewalk. In general, street trees should be spaced 5 9 m apart on centre depending on expected spread at maturity. Small trees should be planted 5 m on centre, Medium trees should be planted 7 to 8 m on centre, and large trees should be planted 8 9 m on centre. These spacing guidelines should be considered general targets that may be adjusted to local street conditions.
- Where site constraints prevent exact spacing of street trees, it is better to place a tree slightly off the desired rhythm than to leave a gap in the planting pattern.
- Provide sufficient soil volume and area to support a healthy tree to maturity. The minimum soil volume is 16 m³ per tree with direct access to an additional 14 m³ per tree.
- Provide continuous street tree pits for maximum soil area for roots to spread, and water and air to penetrate.
- Coordinate street planting with utility location to

- minimize disruption and ensure adequate space and growing conditions for trees.
- Install tree guards to protect tree trunks from damage in high pedestrian use areas.
- When locating trees or landscaping in the boulevard near corners, they should be located to assure visibility of traffic signals, signs and sight lines.
- Allow sufficient room for tree canopies to grow and develop without conflict with other buildings or sidewalk elements.
- Trees should be planted a minimum of 2.0 m from the curb (2.5 3.0 m is recommended).
- Where applicable, double rows of trees should be planted in parallel to enhance the pedestrian realm and identify the importance of the street.
- Trees are especially valuable to pedestrians at intersections, however this need must be balanced with slight lines and clear views of traffic control devices. Strategic placement of trees is important to improve pedestrian and motorist conditions. The four trees at each intersection (one on each corner) should be large canopy species with high branching to visually enclose the intersection while maximizing visibility. Street trees should not be planted closer than 9 m on centre from the intersecting curb face.
- Street lighting should be coordinated with tree selection, placement and pruning so that they do not conflict with each other. Street lights should be generally placed half-way in between trees.

Trees in Medians

- Trees should only be planted in median strips that are 4 m or wider, including the curbs.
- Trees planted in medians should have canopy structures that provide visibility or be upright and columnar in form.

Continuous Trenches

- Pits, trenches or planting beds should have a topsoil layer with an organic matter content of 10 to 15 % by dry weight and a pH of 6.0 to 8.0. The topsoil layer should have a minimum depth of 60 cm.
- Subsoil should have a minimum total un-compacted soil depth of 90 cm.
- Minimum soil volume is 16 m³ per tree with direct access to an additional 14 m³ per tree.

Structural Soil Cells

In urban conditions of high pedestrian activity and space limitations, the use of alternative planting methods must be taken into consideration. This includes the use of enhanced planting strategies such as structural soil cells. Use of soil cells should also be considered for landscapes constructed over structured parking.

Planting Methods

A variety of planting methods for street trees are to be utilized within the VMC in appropriate locations. These include:

- 1. Continuous trench planting with:
 - a) Tree grate
 - b) Curb height wall
 - c) Seat height wall
- 2. Tree Tubs and Planting Islands









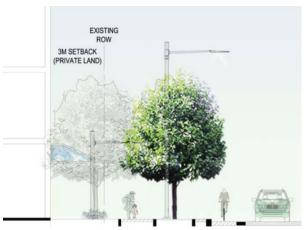


Figure 6.3: Continuous Flush Hard Surface for High Traffic Pedestrian Zones

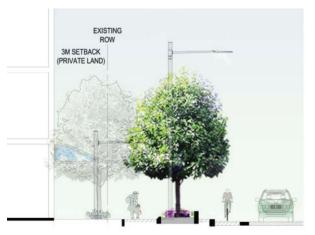


Figure 6.4: Continuous Curbed Tree Trench with Groundcover (optional 0.45 m wall)



Figure 6.5: Seat Wall Height Planter





Surface Treatments

Design guidelines for surface treatments have been developed to add interest and visual coherency to streetscapes through surface pattern, colour and texture. The intention is to ensure physical unity between development projects along a street, and between the public and private frontage zones within the boulevard, through the application of a common palette of paving materials and specific paving details. The City-Wide Streetscape Implementation Manual should be referenced with respect to paving material options for standard urban, enhanced and premium level of service streets.

Guidelines

- Surface materials and colour palette should reinforce the unique identity of the VMC.
- On streets that run between park blocks, special surface treatments should highlight pedestrian priority and connectivity.
- Surface materials could be used as an identifier and branding for "The Loop".
- Concrete will be used as the major material for sidewalks.
- Where concrete paving and natural stones are appropriate, they shall be large and durable.
- Paving should be non-slip when wet.
- Permeable surfaces will be used as the major material for trails and pathways in Environmental Open Spaces.
- Trails and pathways in parks and open spaces will coordinate with the other surface treatments in the park design.

Cohesive Surface Treatments

A series of cohesive surface treatments will be implemented within the VMC for a unified public realm, including the following elements:

- 1. Permeable paving
- 2. Continuous surface paving connections between park blocks
- 3. Paved crosswalks
- 4. Corner paving
- 5. Accessible ramps

Permeable Paving

- Permeable paving is a low impact development measure that may be used in streetscapes, parks, and open spaces. Maintenance of permeable paving is minimal but essential to maintain its water infiltration function. Interlocking concrete paving requires annual maintenance such as vacuuming and low-pressure washing to clear out voids and to extend the paver's functional life.
- Permeable paving will be applied to Blue Streets and the Highway 7 streetscape within the VMC (the continuity strip of the vivaNext rapidway).

Continuous Surface Paving Connections between Park Blocks

- Continuous surface treatments across the right- ofway, on the flexible streets and mews for example, provide a comfortable and spacious pedestrian environment, indicating to vehicles to slow down and share the street.
- Specialty paving extends across the street and sidewalk zones providing a visually consistent space and indicating a pedestrian-first space.
- Use of colour and tactile qualities of the surface treatment indicate areas of vehicle passageway for the visually-impaired.
- Sidewalk paving is flush with road paving or use of a modified curb.

Bold paving patterns can be used for continuous street paving on Millway Promenade, flexible streets, and at raised intersections.

Paved Crosswalks

- Crosswalks shall have a distinct surface treatment from the roadway to delineate the crossing area, improve visibility and comfort for pedestrians, and slow traffic.
- Paved crosswalks should be located adjacent to schools and community facilities.
- Crosswalks should be 2.5 m in width, minimum.
- · Paving should be flush with adjacent street paving.
- Paving should align with accessible curb ramps.
- On Regional roads, a thermoplastic paving surface is preferred.

Corner Paving

- Specialty paving with distinct colour / texture should be considered at street corners - this allows for a hint of texture and color without being too costly.
- The corner paving area should extend a minimum of 10 m in both directions from the intersection corner and extend into private streetscape.
- Paving should be flush with adjacent sidewalk paving.
- Corner paving should incorporate accessible ramps.

Accessible Ramps

- All streets must be fully accessible through curb ramps, scored surface, and clear passageway.
- Cast-in-place concrete, with anti-slip finish.
- Ramps should not exceed a 5% slope, with handrails where appropriate.
- Tactile surfacing and a minimum 70% contract level with surrounding paving.











Lighting

Guidelines

- All lighting standards of the local region and municipality will apply
- All street, pedestrian, and feature lighting should be coordinated with adjacent building uses in order to provide appropriate illumination levels
- Street lighting poles should be in line with street trees
- Lighting fixtures should be durable, vandal-resistant, and easily replaceable
- LED lighting should be utilized for all streetscape and park lighting
- Ensure energy efficiency by using light only where needed for the task, for the periods of time required A lighting control system will assist in saving energy by turning lights off and on as required for various functions
- All lighting should strive for and meet AODA standards



Street Lighting

Lighting Types

Street Lighting

- Contemporary style
- Capable of incorporating pedestrian scale light fixtures and street banners

Pedestrian Lighting

- Contemporary style
- Convey character and reinforce pedestrian scale
- Coordinated with street lighting

Parks and Open Space Lighting

- Steel or aluminum material
- Contemporary style
- Fixtures selected as part of park design process

Feature Lighting

- Feature lighting that spans the street could be considered for the Millway Avenue pedestrian promenade
- Feature lights should be considered at corners on select Minor Collector roadways
- 'High-Tech' lighting such as fiber optic cable should be considered



Pedestrian Lighting

Lighting Requirements

Safety, Security and Comfort

- Full colour, glare free light
- Provide adequate vertical illumination levels to avoid shadowing and dark areas

Lighting Hardware

 High-quality lighting hardware from a major manufacturer for ease of replacement of parts and fixtures, and maintenance considerations

Light Poles

- Street light poles are between 6 and 7 metres high
- Pedestrian light poles are between 4 and 5 metres high
- Tall 'mast' light poles, recommended for Millway Avenue pedestrian promenade, should be between 20 and 25 metres high
- Avoid using light poles for traffic signals and signage

Luminaire Criteria

- A low level of horizontal luminance (1000 4000 cd/ sm) is necessary
- Excessive brightness, over 4000 cd/sm, must not go above a 65 degree angle from the vertical
- For streets, the TAC Guide for the Design of Roadway Lighting should be followed

Lamp and Illumination Criteria

 Avoid glare through proper lighting design management

Trespass and Pollution

- Ensure that light is not wasted into the sky contributing to light pollution
- TAC standards shall be followed for light trespass and pollution considerations





Feature Lighting

Wayfinding and Community Identifiers

Wayfinding

Urban wayfinding elements include signs, paving patterns and textures, street furniture, symbols, building numbers, banners, and signboards. Good wayfinding signage and information planning is a key requirement to provide a successful, userfriendly experience for citizens and visitors to the Vaughan Metropolitan Centre. The basic objective is to develop a comprehensive information system that serves as many people as possible, according to the following guidelines.

- Information clues (Architectural + Graphic + Tactile) provide environmental information to help people understand and navigate the spaces electively. Wherever possible attention to creating opportunities to deliver environmental information clues to further the communication of the information is warranted.
- A hierarchy of wayfinding and identity elements is recommended to be developed for all of the urban wayfinding elements, from the west and east gateways at Highway 7 to the street furniture, signs, symbols, building numbers, banners, and signboards. A number of examples are set out pertaining to some of the street signage and identity elements that could form an important part of the project.
- Highway 7 and Millway Avenue should be given special prominence through lighting, signage and boulevard materials.

Further detailed work for Wayfinding is required City-wide. As well, the City needs to pursue a sign by-law for the Vaughan Metropolitan Centre, as part of the implementation process.

Architectural Communication

- Clearly identified gateways and routes
- Landmarks are easily identifiable
- Public information points located at key decision points
- Use of materials, lighting, paving surfaces

Graphic Communication

- Use of standardized words, terms and names
- Messages and signs are sized appropriately for viewing distances
- Letterforms selected shall conform to AODA guidelines
- Use of standardized maps and right-reading orientation

Tactile Communication

- Provide Grade 2 level braille and use raised symbols on signs identifying permanent destinations
- Establish tactile 'pathways' to information areas using textural paving and different materials













Effective Wayfinding

A number of information clues shall be in place to help people navigate the VMC, including:

- 1. Identifiable landmarks
- 2. Lighting for wayfinding
- 3. Standardized maps
- 4. Easily viewable signage
- 5. Textured paving

Community Identifiers

Street Banners

Street Banners are a sign constructed of a pliable material and typically installed on a street pole on a temporary basis. Banner locations, design, fabric, size, mounting heights, attachment specifications and duration must be approved by the City. Banner designs should be approved by Council prior to production.

- Banners should be designed to complement the public realm and surrounding environment.
- Designs should be easily read by pedestrians and motorists. Graphic are most effective when they are large, bold, simple and visually pleasing. Graphic symbols are preferable to text. Title blocks and text should be kept to a minimum. Text should be large point size for easy readability at a distance.
- Banners should be clean and free of fading, rips or tears.
- Materials should be selected for durability and dimensional stability.
- Colour pigments or dyes should be selected for exterior applications and be resistant to fading or colour bleeding.
- Banners should not obscure or interfere with regulatory traffic signage, pedestrian crossings or traffic control signals.

Information Kiosks

Information kiosks are small free-standing structures that provide free information to residents, visitors and tourists, such as maps and pamphlets.

- Information kiosks should be designed to complement the street furniture palette and the public realm within the VMC.
- Kiosks should be strategically located in areas with high pedestrian traffic, particularly along Highway 7 and Millway Avenue, at high profile locations, and at key decision points.
- Material should be durable and vandal resistant for durability and maintenance.

Building Signage

Building signage is primarily utilized for retail, commercial and office uses. The City should pursue a sign by-law for the Vaughan Metropolitan Centre, as part of the implementation process.

- Building signage should identify and be simple rather than "busy".
- The overall design of a sign, including its size, shape, material, texture, colour, and method of lighting, should be compatible with the building's architecture.
- Wood, metal, and glass signs are preferred materials. Plastic signs are less desirable.
- Back-lit fluorescent illumination is not recommended, except for individual channel letters.

Accent Identification Plaques / Pavers

Accent plaques and pavers are embedded or laid flush in the streetscape paving material. These can provide directional cues, interpretive material, neighbourhood identification, and landmark / node identification.

- Accent plaques and pavers should be designed to complement the design palette and public realm within the VMC.
- Plaques should be of a high quality and durable metal material, such as bronze.
- Pavers should be of a high quality and durable stone material, such as granite.
- Overall design should be simple and easy to identify.
- Accent plaques or pavers should be strategically located at key intersections, landmarks, special places in areas with high pedestrian traffic.









- 2. Information Kiosks
- 3. Building Signage
- 4. Accent Identification Plaques / Pavers





6.2 Public Art

Public art will be an important element of the VMC's public realm, adding culture, beauty and interest

(4.4.8 VMC Secondary Plan)

Public Art Strategy

The public art strategy for the Vaughan Metropolitan Centre creates a site-related spatial framework to accommodate public art initiatives within the VMC planning area. The strategy focuses on the public open spaces and streets and considers their integration with publicly-accessible private spaces. This strategy recommends that artists participate on the design teams for the public realm project opportunities throughout the VMC.

Art Integration

The seamless integration of public art into the streetscape, parks and open space framework will elevate the design quality and visual interest within the VMC. The sustainable use of water, being a key theme within the landscape concept, is an important aspect that should integrate public art elements.

In addition, integrating temporary expressions of art throughout the development of the VMC will reinforce the vision of an exciting and vibrant urban centre. Refer to Section 7.1 for strategies related to temporary installations.

Publicly Accessible Private Spaces

Individual Development Sites

Location and Significance

There are numerous sites along major streets and publicly accessible spaces within private development projects.

Purpose and Function

Public artworks located on private lands increase visual interest along streets and within publicly accessible private spaces.

Potential Themes

Opportunities to relate to neighbourhood character and landscape spatial themes as noted for the specific public spaces as follows.



Artist: Linda Covit. An example of a private sector, percent for art project that enhances the streetscape while providing detail and interest for the building that the artwork was commissioned for.

Public Spaces

Black Creek Park

Location and Significance

A continuous north-south, public open space stretching from the existing stormwater management pond north of Highway 7, south to Highway 407. Located directly adjacent to Jane Street, a high-order regional arterial street, this green corridor occupies a prominent location in the centre of the VMC.

Purpose and Function

Stormwater management corridor and public open space including the rehabilitated Black Creek, two stormwater management ponds, pedestrian bridges and a linear urban park.

Potential Themes

Public art and landscape development intertwined to tell the story of water in the VMC related to the natural heritage of the Black Creek / Humber River watershed.



Artist: Jill Anholt. An example of a multi-disciplinary design team addressing on site water treatment as a public demonstration of the principles of water management while proving public amenity through the creation of a public park.

Urban Park North

Location and Significance

A connected east-west public open space north of Highway7, stretching from Millway Avenue on the east to Applewood Road on the west and bounded by Vaughan Street to the south and Apple Mill Road to the north. With its prominent location directly associated with the KPMG office building, subway station and bus terminal at Millway Avenue and Vaughan Street, it occupies a prominent place within the transit hub.

Purpose and Function

An urban park and square bounded on all sides by public streets.

Potential Themes

Public art and landscape development throughout the spaces on a block-by-block / point-by-point basis focusing on interaction and movement through the space and connecting with the Millway Avenue / subway station promenade.



Artist: Ian Sandler. An example of a public artwork that engages water as a narrative device to tell the story of a submerged watercourse (Taddle Creek).

Urban Park South

Location and Significance

An east-west open space south of Highway 7, stretching from Jane Street on the east to past Edgeley Boulevard on the west and from Doughton Road on the north to Freshway Drive on the south. Located in the centre of the "south of 7" community it connects to the Black Creek Park, Millway Avenue and Jane Street, and provides a central open space focus for this area of the VMC.

Purpose and Function

A connected urban park that intersects with Millway Avenue promenade and Jane Street with an opportunity to link, via a proposed pedestrian bridge, to the Black Creek Park. This larger urban park has the potential to be an important focal point for the community and region, engaging linear and sequential routes through the park.

Potential Themes

Public art and landscape focusing on a regional landscape theme including wetlands, meadows and forests as represented in the landscape archetypes, connecting to the Black Creek Park.



Olympic Park, Seattle Washington. This sculpture park takes the form of an extended pedestrian route while providing multiple opportunities for permanent and temporary artworks.

Boundary Forest

Location and Significance

A linear edge along the western and southern boundaries of the VMC immediately adjacent to (and potentially within) the Highway 400 and 407 corridor rights-of-way. This location provides a high profile boundary for the VMC which is highly visible from these inter-regional highways.

Purpose and Function

A boundary landform and vegetated corridor surrounding and buffering the VMC from the surrounding highways.

Potential Themes

An opportunity to create an integrated landscape, boundary forest and public art initiative along this highly visible edge condition to the VMC.



La Promenade Samuel-De Champlain, Quebec. An example of a linear park combining landscape design and public art while providing opportunities for permanent artwork installations and temporary sculptural exhibits.

Neighbourhood Parks

Location and Significance

Smaller scale parks are located within the VMC and associated with each neighbourhood quadrant.

Purpose and Function

Neighbourhood parks serve recreational and social interaction functions at the local level.

Potential Themes

An opportunity to derive unique landscape and public art themes in each neighbourhood based on the location of each park relative to their open space and community contexts within the VMC.

Streetscape and Public Squares

Location and Significance

The entire streetscape network and numerous squares through the VMC are potential areas for the consideration of public art opportunities, particularly at gateway intersections, in public realm squares and publicly-accessible private spaces.

Purpose and Function

Streetscapes and squares serve important social interactions functions at the neighbourhood and community-wide level.

Potential Themes

An opportunity to support and integrate landscape and public art themes within each neighbourhood to create a unique identity.



Artists: Anne and Patrick Poirier. An example of a multicomponent artwork that defines public space while providing interest along the streetscape.



Artist: Eldon Garnet. An example of an artwork that supports and integrates landscape and public art themes within a neighbourhood to create unique identity.

6.3 Water

The local hydrological system will be designed to minimize waste and runoff and maximize positive impacts on the natural environment.

(2.0 VMC Secondary Plan)

Water is an important theme in the Vaughan Metropolitan Centre. Because of the significance of water on the site, both surface and sub-surface, a sustainable approach to water management is needed to build a resilient city. In the VMC, parks, open spaces and streetscapes will be designed to collect, filter, infiltrate, store, and in some cases, harvest water for re-use. Additionally, the creative use of water as a design element will highlight and celebrate water.

At the urban, precinct, and site scales, low impact development (LID) techniques and sustainable urban watershed management practices integrate stormwater management into the planning process. Innovative stormwater collection and harvesting systems and other green technologies are part of the creation of sustainable landscapes. Integrating them into the aesthetic design of the public realm contributes to the VMC brand.

Low Impact Development (LID)

The goal of LID is to reduce and/or mitigate any negative impacts to the hydrology of a watershed affected by development. By employing various measures, LID manages the removal of stormwater from urban areas in a manner that emulates nature. LID manages stormwater at its source using distributed micro-scale source controls as opposed to a centralized control in traditional practices. By doing so, the natural hydrologic characteristic of the watershed can be maintained even with urban development. Ultimately, LID can maintain and restore the watershed's hydrologic and ecologic function.

In addition to slowing down the runoff, LID also improves runoff quality. By relying on natural features and processes, LID uses natural hydrologic functions which lead to simple and low cost methods. The integration of stormwater management in the site planning process enables LID to contribute to preventative stormwater management techniques as opposed to mitigative.

Recommended LID Measures for Blue Streets

The Blue Streets provide an excellent opportunity to feature innovative LID measures within the VMC. Typically, Blue Streets are associated with parks and open space areas on at least one side, while the other side of the Blue Street is often a private development site. Development sites are required to deal with all associated storm water on their individual sites through the use of green roofs, underground storage tanks or other means of detention. The adjacent public realm areas of streetscape boulevards must also deal with storm water run-off. Within the VMC, this is typically dealt with through the traditional system of catch basins along the street.

However, for the Blue Streets, it is recommended that additional surface paving, infiltration, inlets and subsurface detention features be considered. For streetscapes on the development block side of the Blue Street, these include:

- Permeable paving within on-street parking lanes
- Permeable paving within amenity areas in the boulevard
- Planters supporting street trees and associated shrub and perennial planting which will allow infiltration to groundwater
- Silva cell structures (or approved equal) to provide additional subsurface storage and treatment of storm water run-off
- Overflow drains connected to storm sewer system

For streetscapes on the park side of the Blue Street, surface related storm water management features and structures are recommended. These include:

- Permeable paving within on-street parking lanes
- Permeable paving within amenity areas in the boulevard
- Planters supporting street trees and associated shrub and perennial planting which will allow infiltration to groundwater
- Silva cell structures (or approved equal) to provide additional subsurface storage and treatment of storm water run-off
- Surface related as well as subsurface connections from planters and other infiltration to in-park bioswales and pond systems
- Use of grade changes and subsurface and surface related structures is encouraged to provide visual amenities and habitat within park and open spaces





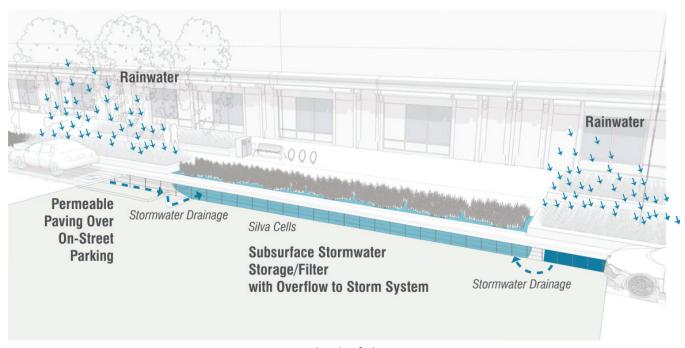


Figure 6.6: Stormwater Management Measures on North Side of Blue Streets

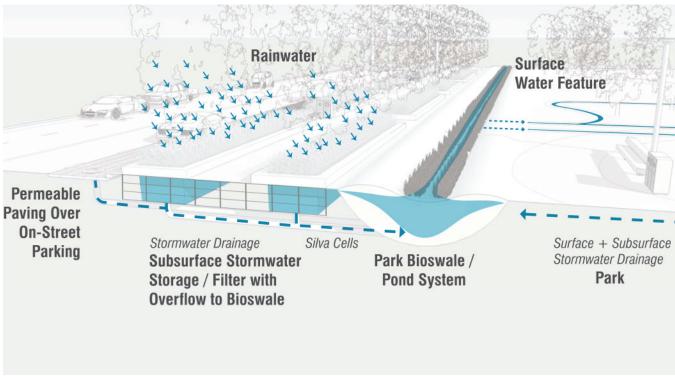


Figure 6.7: Stormwater Management Measures on Blue Streets at Parks

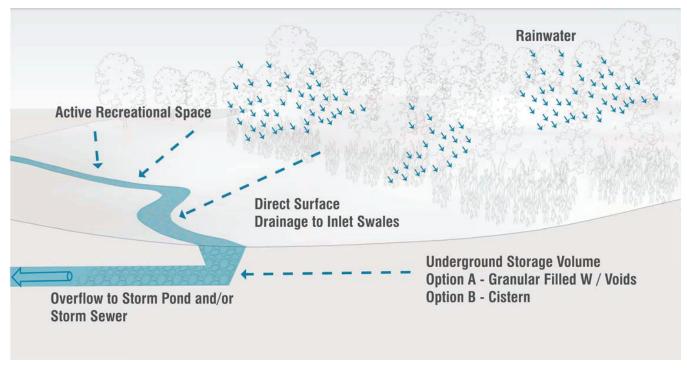


Figure 6.8: Stormwater Management Measures for Parks

Other Potential LID Measures

LID measures and streetscape elements that improve surface water quality, incrementally reduce stormwater runoff, and promote infiltration are encouraged within the VMC. These practices, often used as pre-treatment for other stormwater management practices, slow runoff and reduce peak flows, settle particulates, reduce pollutants and increase groundwater recharge.

1. Structural Soil Cells

Subsurface soil cell systems combine tree planting and stormwater management. Soil Cells may be used to reduce peak flows and pollution, and also enable runoff to be used to irrigate the trees instead of potable water.

The soil cell structures provide a void space for tree planting soil to support tree root growth under loaded hardscapes such as sidewalks, plazas, parking laybys.

Soil Cells may also be used for rainwater filtering, detention and retention with a system of perforated and solid rainwater distribution lines. By using a bioretention mix, the soil also acts as an on-site stormwater management system, providing a source control for the stormwater that flows off the road and sidewalk. Curb cuts, Catch Basins, Porous Pavers, Roof leader disconnections are all examples of options to provide an access point for water

to enter the Soil Cell system via the tree trenches after which it is distributed through the soil in the Soil Cells through a piping system.

In addition to managing the rate and volume of stormwater (Peak Flow Reduction), the soil also improves the water quality, acting as a filter to remove Total Suspended Solids (TSS) and other pollutants such as Nitrogen and Phosphorus before discharging the water through a drain line to a catch basin.

2. Infiltration Trenches (Bio-swales)

- Allows water to infiltrate on site
- Reduces volume of stormwater and reduces quality issues in receiving streams
- Removes particulates and pollutants through soil absorption

3. Permeable paving

- Paving material made without fine aggregate allowing water to infiltrate through paving
- Minimizes volume of surface runoff

4. Constructed Wetlands

- Shallow pools developed for stormwater treatment by wetland plants
- Constructed to improve water quality
- Minimizes pollution entering water bodies









5. Detention Ponds / Dry Ponds

- Shallow depression that collects stormwater temporarily while slowly releasing it
- Reduces flooding by holding stormwater in a pool, delaying discharge
- Removes limited amounts of pollutants

6. Retention Ponds / Wet Ponds

- Ponds that maintain a permanent pool of water as well as detaining stormwater temporarily
- Allows settling of suspended solids to bottom and associated vegetation removes pollutants

7. Eco-Roofs

- Eco-roofs may be either green roofs which support vegetation, or cool roofs which reflect the sun's thermal energy
- Should be installed on washroom / change room facility buildings in parks and open spaces
- Eco-roofs are also encouraged to be installed on both public (community centre, libraries, schools,etc.) and private buildings (office, residential, etc.)
- Provides educational opportunities and helps to reduce the urban heat island effect

8. Landscape and Vegetative Practices

Sustainable landscape and vegetative practices can include:

- Vegetative buffer strips
- Band of vegetation, grass or shrubs around streams or ponds
- Grassed swales
- Shallow grass-covered channels







Low Impact Development Guidelines

- Design rainwater, stormwater, and water features as aesthetic and functional parts of the streetscapes, parks, and open spaces to contribute to the quality of life and sense of place in the VMC
- Water provides opportunities for education, interpretation, and public art
- Rainwater /stormwater-capture systems and subgrade to minimize run-off and provide irrigation is required
- 5:1 ratio of drainage area to infiltration bed is recommended
- Infiltration beds should be designed with buffer strips of clear gravel around the perimeter and a substantial drainage layer (clear gravel wrapped in permeable non-woven geotextile and a perforated drain pipe with filter sock) designed to store at least a 3 cm rain event and discharge excess water to larger detention basins
- Infiltration beds should also provide for overflow
- Ensure input from different disciplines early in the schematic design phase to assist in identifying potential areas for subsurface infiltration
- A geotechnical engineer shall be contracted to ensure success of the installation
- Amend existing soils to increase porosity as necessary
- Do not use infiltration techniques if there is insufficient depth to groundwater table
- Collect water from high-pollutant activities and provide water quality treatment measures before runoff areas drain elsewhere
- Ensure that permeable paving is constructed in the appropriate subgrade and the materials are free draining away from adjacent road base



6.4 Community Gardens

A community garden is a shared space where people meet and grow fruits, vegetables, herbs, flowers, ornamental plants, and fruit bearing trees and shrubs collectively. Community gardens may incorporate a range of community amenities, food production, education, operations and management approaches.

The City of Vaughan Community Garden Policy provides additional information related to community gardens.


Design Considerations

- The garden should receive a sufficient amount of sunlight per day in spring, summer and fall.
 A minimum of six hours of direct sunlight is recommended.
- 2. Soils should be tested in accordance with Ontario Ministry of Environment standards to ensure that the soil is free from contaminants and the site is suitable for gardening and food production. Contaminated sites may consider the use of raised beds, container planting, and fresh soil.
- Orient plots for optimal growing conditions, with consideration of wind patterns, sun/ shade patterns, drainage patterns, overhead tree canopies and proximity to toxic tree species (such as Black Walnut) which inhibit growth of many garden plants.
- 4. Rotation of garden plots and crops to minimize the impact and infestation of disease and insect outbreaks.

- 5. The inclusion of companion plants which naturally deter unwanted insects and/or plants that provide habitat for beneficial insects such as bees, ladybugs, praying mantis, spiders, etc.
- Use of solar pathway lighting and entrance lights to provide visibility and enhanced safety during evening hours.
- 7. The provision of common spaces for rest areas, children's play, group activities (school groups, picnic area etc.), and stroller parking.
- 8. Areas of shade within the garden site to provide places of comfort for garden users on hot summer days.
- 9. The provision of bicycle parking.
- 10. Adjacent space for a loading zone (deliveries and pick-ups).
- 11. Access to washroom facilities for community garden users.

Design Guidelines

- 1. Ensure physical accessibility, where possible, in accordance with the principles of universal accessibility design of pathways and ramps for all ages and abilities.
- 2. The garden should be visible from the public realm and/ or from publicly-accessible pedestrian areas.
- 3. The perimeter of the garden site should be designed to harmoniously integrate with the surroundings.
- 4. Storage areas, compost facilities, rain barrels, and structures (sheds, greenhouses etc.) should be sited and designed with consideration of adjacent land uses and comply with all building standards and permit applications.
- 5. Garden sites must be able to access existing municipally managed water infrastructure. As water is a limited resource, garden sites are encouraged to use water resources sparingly and/or implement a rainwater collection system for irrigation, pending the City's guidance, review and approval.
- 6. Fencing must comply with City of Vaughan Bylaws.
- 7. Posted signage must comply with City of Vaughan Signage By-law.
- 8. The garden should be kept clean and well maintained at all times throughout the year.



6.5 Utilities

The Streetscape Plan for the VMC envisions a much more urban approach to streetscape design requiring greater emphasis on a higher quality pedestrian and social environment as well as places for cyclists, on-street parking and transit. These increasing demands for space within the right-of-way also place additional coordination requirements on utilities and municipal services.

Utilities

Hydro poles and utilities have a significant negative impact on streetscape design and public realm in a metropolitan centre such as the VMC. The possibility of under-grounding these services in the future would be a significant improvement to the quality of the overall streetscape design and pedestrian environment; recognizing that there is a major cost involved in doing so.

Section 4.4.9 of the VMC Secondary Plan identifies a number of policies related to underground and above ground utilities, as follows:

- Generally, all electrical and telecommunication cabling within right-of-ways, including proposed piping for district energy, shall be located underground.
- The integration of necessary above ground utility infrastructure in adjacent buildings shall be encouraged.
- Any utility boxes required within the right-of-way shall be well integrated with the design of the streetscape.

Typical locations of underground utilities have been identified in Figure 6.9. The placement of these utilities shall conform to the City of Vaughan Engineering Design Criteria and Standards (March 2004).

Additionally, trees are considered an integral part of the streetscape infrastructure, and as such coordination between street trees and utilities must be integrated early in the process.

District Energy

The City is working with landowners to implement a district energy system to serve public and private development.

The infrastructure related to this system is recommended to be placed under the pedestrian sidewalk zone of the streetscape, where feasible, to aid in snow clearing and sidewalk maintenance during winter months.

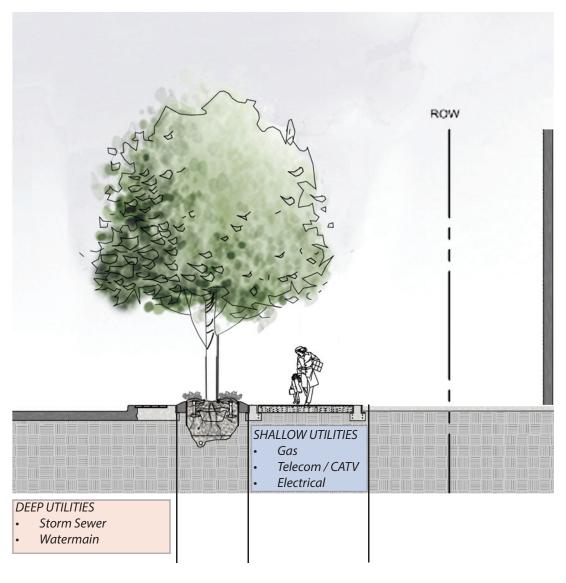


Figure 6.9: Typical Below-grade Utility Locations

7.0 Implementation + Phasing

- 7.1 Implementation Strategy
- 7.2 Phasing
- 7.3 Operations + Maintenance

7.1 Implementation Strategy

The Streetscape and Open Space Plan is organized around the principles of contemporary city building where public realm and private development are mutually supportive and integrated. The City of Vaughan's Streetscape Implementation Manual and Financial Strategy will provide additional information on level of service, streetscape design guidelines, costing methodology, funding and implementation strategies.

In order to ensure that the vision for VMC is achieved in the long term, a special reserve fund should be established for public art, programming and long term operations of the VMC. This will be developed through the Cultural Framework and Public Art Plan for the VMC, commencing Fall 2014.

Streetscapes, parks and open spaces are essential infrastructure components for the Vaughan Metropolitan Centre, not simply the icing on the cake. As such, it is important that they are implemented as early in the process as possible, ideally in advance of development or in coordination with on-going private and public development as it occurs.

Benefits of this approach are that these components create an attractive and functioning public realm environment for future communities, much in the same way that park components, such as Cork Town Common, have been developed well in advance of the West Don Lands community in

Strategies

- 1. Public Private Partnerships
- 2. Public Ownership
- 3. City Region Partnerships
- 4. Creating Connectivity
- 5. Design Competitions
- 6. Development Information Centre
- 7. Temporary Installations
- 8. Utility Coordination
- 9. Construction Management
- 10. Site Protection and Rehabilitation



Public Private Partnerships

Essential to the successful realization of the VMC is the need to understand the importance of establishing strong public private partnerships. Neither the public sector nor the private sector can achieve the vision of the VMC Streetscape and Open Space Plan on their own. Positive and mutually supportive public private partnerships are key components of the successful implementation of the streetscape, parks and open space network.

Partnership Strategies

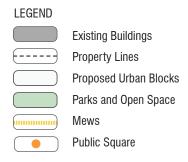
- The City will work with the development industry to prepare design guidelines and standard specifications for developer-build parks.
- Partnerships, joint ventures and other related service delivery initiatives will be required.
- Investigate multi-use, integrated service delivery and shared financing opportunities.
- Where applicable, coordinate parkland with the York Region School Board to maximize the integration between facilities and the efficiency of shared space use.
- A business plan shall be required for all capital park projects which will form the basis for the incorporation of the initiative into the City's capital budget forecast.
- Performance measures and monitoring techniques shall be developed to track the achievement of desired outcomes.
- An example of a current City of Vaughan partnership program is the award winning Dazzle Me! Challenge which invites community groups to bring forward ideas and initiatives that will improve public spaces in our City.

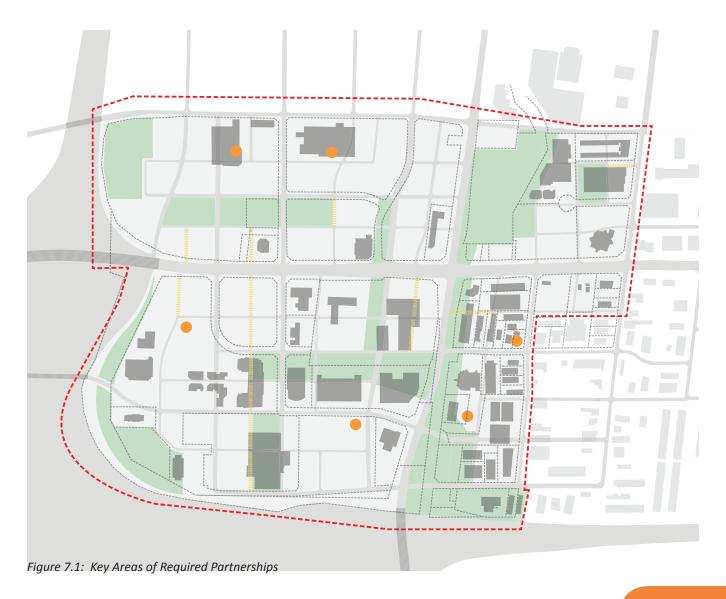
Public Ownership

Public ownership of parks and open spaces in the VMC relies largely on a strategy of private land development and conveyance of land for the creation of public space. A key part of this strategy will be the negotiation of parkland dedication in conformance with this Plan and the VMC Secondary Plan for conveyance to the City together with the necessary cash-in-lieu of parkland dedication so that the design and development of parks and open space lands can be initiated as soon as possible.

Parkland dedication and / or payment of cash-in-lieu of parkland dedication shall be in accordance with the Planning Act and Section 7.3.3 of Volume 1 of the City of Vaughan Official Plan. The Official Plan directs these funds to be used by the municipality to acquire parkland. Publicly accessible privately-owned open spaces shall not count toward parkland dedication.

successful realization of the VMC requires strong public private partnerships





City - Region Partnerships

There are a number of opportunities for the City of Vaughan to partner with York Region for the implementation of certain aspects of the VMC. These include but are not limited to:

VivaNext

VivaNext has responsibility for developing bus rapid transit and associated streetscapes along Highway 7 through the VMC study area. Through an early deliverable for this study, an enriched streetscape design for Highway 7 associated with the BRT was undertaken as part of the infrastructure within the roadway. As such, the implementation of the streetscape as part of this plan will be dovetailed with the BRT program and funded jointly through the VivaNext development program and the City of Vaughan. The VivaNext portion provides the complete streetscape components with additional customization and special identity features added by the City of Vaughan.

York Region Municipal Streetscape partnership Porgram (MSPP)

In 2006, York Region established a cost-sharing program for streetscape projects on Regional roads to encourage partnerships with local municipalities for a higher level of streetscape design on Regional roads. This is a capital streetscape funding model which offers three tiers of funding ranging from 25% to 50% funding based on the project's location and relation to the 10-Year Capital Roads Construction Program. Projects are initiated by local municipalities and applications made to York Region to fund capital improvements such as sidewalk paving treatments, median treatments, enhanced landscaping and street tree planting, decorative light standards, water features, and public art. It should be noted that as a condition of funding, the local municipality will assume the operations and maintenance of these streetscape enhancements. While Highway 7 is being implemented by VivaNext, this program should be considered for Jane Street as a longterm opportunity that would potentially represent a significant source of funding in the future.

The Municipal Streetscape Partnership Program reinforces the importance of partnerships and collaboration between York Region and its local municipal partners on these primary urban corridors and throughout the Region.

York Region Pedestrian and Cycling Municipal Partnership Program (PCMPP)

The Pedestrian and Cycling Municipal Partnership Program offers local municipalities, conservation authorities and other agencies the opportunity to cost-share on the implementation of local pedestrian and cycling infrastructure that promotes active transportation. Like the Municipal Streetscape Program, the Pedestrian and Cycling Municipal Partnership Program supports Regional priorities but focuses on trail infrastructure both inside and outside of the Region's road right-ofway.

Similar to the Municipal Streetscape Program, the Pedestrian and Cycling Municipal Partnership Program, policy includes criteria that must be met for an application to be considered including that the local municipality must take over all maintenance responsibilities for the proposed infrastructure.

The Pedestrian and Cycling Municipal Partnership Program contributes up to 50% of eligible construction costs. Being Regional roads, the cycling infrastructure proposed along Highway 7 and Jane Street is eligible for this program.

Other Partnership Opportunities

The City and Region could also partner on other initiatives including York Region Greening Strategy through the greening of the environmental areas of VMC and educational temporary installations or pilot projects throughout the development of VMC.

Creating Connectivity

Development of land parcels in the VMC will occur incrementally over time. The connection between different developments and with the public realm network is instrumental to achieving the vision for the VMC, given the scenario of separate pockets of development over separate phases. The following strategies promote connectivity:

Defined edges to streets, parks and open spaces

A common built form language of massing and scale is needed to frame streets, parks and open spaces in the VMC. Proportions, scale and details of buildings define the urban environment and set the stage for pedestrian animation.

Build parks early in development phases

Establishing public destinations early in development phases will help to establish a social network and physical connections between places.

Unified Streetscape Design

The Design Components Matrix includes lighting, furnishings, paving and planting. Individual developments should reference this matrix to construct a coherent public realm along the street.

Coordinated Interface between Public and Private

The design components matrix outlines common design components and materials to articulate the VMC's public realm. The interface between private frontage and private is connected with this palette and the coordination of landscape systems. The VMC Urban Design Guidelines, to be developed as a future study and design tool, will provide additional design guidance on development interfaces.

Pedestrian Mews and Passageways

Create mid-block connections for pedestrian movement with pedestrian and/ or cycling passageways.

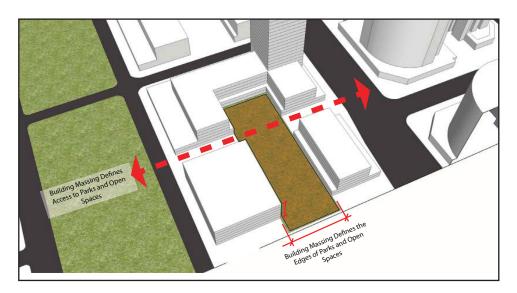


Figure 7.2: Building massing defines the edges of open spaces and provides mid-block linkages

Connecting pedestrian mews outlined in the VMC Secondary Plan street network between development parcels.

Cycling Network

A connected cycling network as outlined in the Plan integrates bicycle use in to the multi-modal transportation system.

The Loop

A recreational trail system that connects destinations within the VMC.

Sustainable Infrastructure

Collaboration between developers and with the City is necessary to implement sustainable infrastructure, such as district energy, between development blocks.

Design Competitions

Design competitions are typically initiated to explore innovative approaches to complex design problems and/or to rethink development areas of high interest within the public profile. Design competitions promote design excellence by:

- Generating new ideas and innovative design solutions
- Stimulating public interest and engagement
- · Highlighting an important or unusual site
- Raising publicity for a project
- Selecting the best design and/or project team through a competitive process

Holding a design competition signifies that the sponsor (public agency or private developer) is open to exploring bold concepts about development and dedicated to leading catalyst projects in the City. Competitions promote design excellence by attracting talented and creative design, engineering, and specialized professionals, often at a national and international reach, and will be a great tool in helping to elevate design excellence and raise the profile of the VMC.

Development Information Centre

Demonstrating the City's commitment to building the VMC and telling the story of its growth and transformation is an essential public communications strategy. The City of Vaughan has already developed a dedicated website and newsletter to this end. A physical information facility located within the VMC site will be a complimentary forum of communication and marketing tool that will provide critical information and updates to visitors, potential investors and future residents. As either a stand-alone facility or integrated within the ground floor of one of the prominent new buildings, the Development Information Centre would be a highly visible, attractive and readily accessible feature within the VMC that communicates the vision and growth strategy for the downtown.

Two current examples of this include the Visitor Centre at the Regent Park Re-Development in downtown Toronto and the interpretive displays for the re-development of the 2012 Olympic Site in the London suburb of Stratford, England.





On-Site Information

An On-site Information Centre may include information communicating the following:

- What is the vision of the VMC?
- Who is involved in building it?
- How is it going to be developed?
- What are the milestones and timelines?



East Village London E20 Development Information Centre, 2012 Olympic Site, Stratford, England

Temporary Installations

Raising the profile of the VMC and creating a sense of its urban character and contemporary identity early in the process is an important strategy to gain public awareness and participation in the development of the downtown throughout its transformation.

The use of temporary installations as a strategy and catalyst to achieve this will require a major programming and coordination effort, but the benefits will create the "buzz" that is needed to elevate City wide awareness and promote activity and vibrancy in the VMC from the beginning.



Temporary Hoarding, 2012 Olympic Site, Stratford, England



Farmers Market, Santa Clara County, California

Installation Strategies

Installations may take many different forms including, but not limited to:

- Temporary landscapes: adaptive landscapes related to regional landscape character or hardscaped outdoor rooms
- **Community gardens:** allotments for urban agriculture or demonstration gardens
- Markets or fairs: regularly scheduled farmers markets or special events and fairs
- **Pop-up uses:** a cluster of small scale shelters featuring local arts and crafts or services
- **Seasonal facilities:** temporary facilities such as a summer beach setting or a winter skating rink
- **Staged events:** an outdoor performance facility for performing arts
- Temporary hoardings: highly graphic hoardings that create spaces that evoke the future ambiance of the VMC and provide useful, multi-use areas to support the above activities
- Temporary scaffolding + building shrouds: temporary expressions of art through the construction process to reinforce the impression of urban development to come



Temporary Window Box Gardens, South Bank, London, England



Temporary Outdoor Screenings, London, England

Construction Management

The phased development of the VMC will involve a number of specific projects involving both public realm and private development sites. It is anticipated that construction activity will continue in the VMC for many years to come. It is therefore important to carefully plan for, recognize and actively manage these activities and their anticipated impacts on the character and function of the VMC.



Informative Construction Hoarding, London, England

Construction Strategies

Key considerations:

- Create site hoarding that minimizes views to the site activities and adds to the character and quality of the VMC through the use of colourful and well-designed solid screening material
- Minimize storage of excess fill materials on the site.
- Create compact lay-down and storage areas
- Maintain public access to public amenities, parks, trails and other features
- Consider phased openings so that facilities and site areas are completed and opened as quickly as possible
- Control noise and dust impacts to the highest urban standards
- Identify routes for deliveries and heavy trucks that minimize traffic and community impact

Monitor protection measures during and

after construction to minimize adverse environmental impacts and contribute to **ensuring** sustainability.

Site Protection + Rehabilitation

Designers should endeavor to preserve existing natural features on site, including slopes and plant groupings. Existing topography should be maintained to the greatest extent possible, and natural drainage ways, such as ephemeral streams, should be protected.

For all construction projects, a site protection plan must be prepared based on a thorough assessment of the existing site conditions. Preservation is an important consideration, as established plant material provides ecological benefits and gives an area more character than a community that has been newly planted. Where appropriate, native plants may sometimes be carefully removed, protected and returned to the site later in the development process.

Rehabilitating on-site soil is better both ecologically and financially than importing soil mixes from elsewhere. Native soils have established communities of micro-organisms necessary for healthy soils and plant growth. Moreover, using on-site materials reduces costs for hauling, which also decreases production of greenhouse gases.

Soil Testing

A soil report will need to be prepared that not only assesses the structural stability of soil formations to support buildings, but also assesses its suitability for stormwater management systems and plant growth. While it is known that the soils in the area of the VMC are poorly draining and that the water table is approximately three metres below the surface, the subtleties of the soil composition and structure in a specific area will need to be assessed for every site and project.

Soil testing is to be carried out at the beginning of the design phase for every area that is to receive a softscape treatment. Tests should include: particle size analysis, nutrients and trace minerals, susceptibility to erosion, biological contents (bacterial, fungal, organic content), percolation (through subsoils) and infiltration (into ground) tests.

Vegetation Protection

- Trees to remain should be watered and fertilized during and after construction to offset the stresses of construction.
- If it is necessary to lower the grade in a root protection zone, porous fills should be used (sand or aggregate to a depth of 30 cm for trees considered tolerant, or 15 cm of organically rich loam).
- Hand digging methods should be employed in the root protection zone, with use of tunneling or an air spade to excavate for utility lines.

Soil Protection and Remediation

- No traffic or storage of materials should be allowed in areas that will eventually be planted or that will serve as part of the stormwater management treatment train.
- Haul routes, storage areas and vegetation protection zones should be clearly delineated.
- Low ground pressure equipment should be used to avoid compaction.
- Exposed soils should be stabilized with permanent vegetation whenever possible. Otherwise use of mulch, geotextiles or seeding should be employed on a temporary basis.
- For deep scarification of compacted soils use a deep "rip" or tine machine to 1.5 times the depth of the bottom of the compaction zone when soil is dry.

Soil Stockpiling

- In situ soils must be tested and topsoil stockpiled when topsoil exists on the site.
- Soil should not be piled over 2 metres high.
- Soil should be covered with erosion protection.
- Creative temporary artistic installations can be made out of soil stockpiles.

Contractor Tasks

Contractor maintenance tasks for softscape shall typically include:

- Ensure that the irrigation system is functioning correctly, as applicable.
- For coniferous plant material, water thoroughly in late fall prior to freeze-up to saturate soil around the root system.
- Remove weeds from the base of trees and shrubs, and from all planting areas, monthly.
- Remove dead, broken or hazardous branches and suckers from plant material.
- Keep trunk protection (if specified) and other hardware in proper repair and adjustment.
 Remove any stakes after one year.
- Water to maintain soil moisture conditions for optimum establishment, growth and health of plant material without causing erosion.
- Replace or re-spread damaged, missing or disturbed mulch.

Utility Coordination

The planning, design and detailed coordination of utilities and service installations, operation and maintenance requires a consistent and integrated approach that reflects and supports the VMC Streetscape and Open Space Plan. This is especially important to assist in the achievement of the streetscape design intent as well as in the management of on-going efforts to reduce the frequency and impact of right-of way construction related to utilities and services. These coordination efforts are required for above-grade utilities, such as electrical services and below-grade utilities such as water, communications, gas, sewer and other utilities.

Above grade electrical poles and wires on Regional streets within the VMC represent a major visual and functional negative relative to high quality urban streetscape development. It should be noted that electrical services are to be located below grade on municipal streets within the VMC. The concept of establishing pre-determined, mutually exclusive and coordinated priority zones for underground services as well as streetscape components is a requirement for successful streetscape development.

7.2 Phasing

Phasing Approach

Phasing of the development of streetscapes, parks and open spaces within the VMC will be based on several key criteria and contingent upon, but not limited to, development agreements and negotiations, ownership of land, coordination with the implementation of private development projects, availability of funds and potential partnerships.

Key Considerations

- Development agreements and negotiations
 provide an important opportunity to
 negotiate the implementation of public realm
 projects, particularly streetscapes, associated
 with each private development according
 to the guidelines identified in this Plan, and
 together with other applicable City standards.
- Ownership of dedicated park land by the City is important in the implementation and maintenance of the parks and open space system.
- Development of streetscapes and parks in coordination with private development projects will drive the process to a great extent. While the exact phasing of all private development projects is unknown at this time, as projects are proposed, development strategies can be addressed together with the owners to realize the vision of the Plan.
- Partnerships for specific projects are an important opportunity where mutual interests can be supported to achieve the full build out of the VMC Streetscape and Open Space Plan.

Proposed Phasing

Priority / Short Term

The first phase of implementation and investment in the VMC is already underway with the construction of the TTC subway extension. As part of an early action plan, a number of additional priority initiatives, at both the local and regional scale, have been identified as having the potential to be implemented in the short term (within the next five years). These priority projects will help transform the VMC in the earliest stages, acting as development catalysts.

Highway 7 Streetscape / vivaNext BRT Stations Streetscape enhancement as part of the VivaNext rapidway transit system implementation, customized for the VMC.

2. TTC Subway Station

Main subway station building and public space fronting Millway Avenue and Highway 7.

3. Transit Square

A square defining the centre of the VMC mobility hub and providing a sense of arrival into the downtown.

4. YYRT Bus Terminal

Regional transit facility located north of Transit Square fronting Millway Avenue.

Black Creek / NE Stormwater Management Pond Stormwater management ponds and associated open space to mitigate flood risk, manage stormwater and revitalize Black Creek.

6. Environmental Open Space

Highway buffer planting and potentially environmental art.

7. **Visitor and Development Centre (continuous)**On-site development information centre.

8. **Temporary Installations (continuous)**Installations of all forms can be implemented

immediately to spark interest in the VMC.

 Construction Management (continuous)
 Aesthetic and construction management activities to occur on all development sites.

10. Public Squares and Parks

Public park space secured through private land development and city investment.

11. Priority Streets

Streetscape enhancements as part of developer site plans currently under review with the City.

Medium - Long Term

A range of potential medium - long term projects are associated with existing, known and anticipated development projects, both private and public. These projects will include implementation of streetscapes, some private amenity spaces and access linkages to public parkland achieved through the development process.

12. Black Creek

Implementation of the revitalized Black Creek and associated open space and urban square.

The introduction of rapid transit on Jane Street provides the opportunity to design Black Creek and Jane Street as one space, to bring the presence of the creek into the VMC and to strengthen pedestrian crossings across Jane Street.

13. Public Squares and Parks

Public park space secured through private land development and city investment.

14. Interchange Way Bridge

Multi-modal bridge spanning Highway 400 including generous pedestrian and cycling infrastructure in the design.

15. Stormwater Management Facilities

NW and SW stormwater management ponds and associated facilities including planting, trails, etc.





7.3 Operations + Maintenance

Operations and maintenance personnel should be consulted early in the design process, so the designer understands their concerns and they understand the sustainability and other design objectives for the project. Ongoing training and education of maintenance staff is also useful.

Business Improvement Areas, development corporations, adjacent land owners, concessions and non-profit support groups should be considered as sources of funding for operations and maintenance.

The operations and maintenance guidelines presented below should be synchronized with the level of service being recommended for each street. Refer to the City-Wide Streetscape Implementation Manual and Financial Strategy Plan for details.

As-Built Drawings

- As-built drawings should be produced for every design project.
- As-built drawings are a most helpful resource for reference and budgeting purposes in the future.

Maintenance Plans

- A maintenance plan and budget should be an integral part of every design project.
- Maintenance plans should include measures to control invasive species and weeds.

Tree and Planting Maintenance

Soil Quality Monitoring

- Maintain the quality of soil by annual application of good quality mulch, such as composted pine bark mulch.
- Monitoring of soil and vegetation should occur regularly and remedial action (fertilization, insect and disease control and corrective pruning) taken as required.

Tree Watering

- York Region has decided to water trees 14 times a year (Street Tree Program Update, March 2011).
- Along Highway 7 and Jane Street (Regional roads within VMC) this will be manual watering during the crucial three year establishment period and during periods of drought thereafter; however, automated irrigation should be considered for use on medians and urbanized boulevards (tree grates, raised planters).
- This schedule should be adequate to all plant needs if drought tolerant shrubs and perennials are selected. However, if droughty conditions exist during plant establishment period, additional watering may be required.

Tree Wrapping

- Tree wrapping with burlap is appropriate for soft-barked species such as maples, but it must only remain on the tree during the winter and be removed the following spring.
- Avoid the use of tree stakes and guy wires. If necessary use rubber or polypropylene bands and flexible stakes, below ground tree staples or anchors.

Perennials and Turf Alternatives

- Perennials should be cut back in early spring to make room for new growth.
- Turf alternatives (Including eco-lawn) may need to be mowed in spring or late fall.

Spring Flushing

 Vegetated stormwater management practices are to be flushed with 6" of water every spring after removal of contaminated mulch. Replace mulch with quality originally specified.

Fertilizer

 Fertilizer should only be used when a soil test shows a deficiency for the type of planting or species of tree selected.

Streetscape Maintenance

Road Sweeping

- Roads, boulevards and medians should be swept and washed in early spring to remove dirt that builds up over winter.
- Roads should also be swept after motor vehicle accidents, spills and construction.
- For public safety, developers and general contractors are responsible for keeping roads near their sites clear of mud and debris.

Structural Soil Cells

- If the structural soil cell system is accidentally unearthed by future excavation in the area, excavation is to be ceased immediately and the asbuilt drawings consulted to determine the limits of the system.
- The impacted portion of the soil cell system should be exposed using hand tools only, inspecting the frames and decks for any signs of damage.
- Replace any damaged soil cell frames or decks and reconstruct any disturbed portion of the system as per the approved supplier's installation guidelines.

Permeable Paving

- Establish a best practices maintenance program to ensure longevity of the paving before restorative action is required.
- Below is a preventative maintenance time line that includes four maintenance suggestions:
 - 1. After the snow melt broom, blow, rotary brush or sweep entire surface; clean debris from paver surface in location of snow stockpile area; and, replenish joint aggregate material after cleaning. Every fifth year, vacuum or power wash problem areas and refill joint material.
 - 2. Late spring broom, blow, rotary brush or sweep debris from paving area, and replenish joint aggregate material as necessary.
 - 3. Late Summer broom, blow, rotary brush or sweep debris from paving area, and replenish joint aggregate material as necessary.
 - 4. Late Fall broom, blow, rotary brush or sweep debris; replenish joint aggregate material as needed.
- For winter maintenance and de-icing, do not use magnesium chloride; do not use sand for antiskid with permeable pavers as it will clog the joint material

8.0 Appendix

- A Region of York Top Performing Street Tree Species
- B Region of York Notable Street Tree Species for Select Planting Sites
- C City of Vaughan Street Tree List
- D VMC Planting Palette

Appendix A: Region of York Top Performing Street Tree Species

Regional road allowances (Highway 7 and Jane Street within the VMC) present an extremely harsh environment for street tree establishment and growth. Only a select group of hardy tree species establish and thrive in this environment. The Regional Municipality of York has developed the following street tree species lists and guidelines to ensure that only those hardy tree species proven to establish and thrive along Regional roads are planted.

The Region continually reviews these lists and guidelines in efforts to ensure they reflect the most current knowledge and are as broad as possible. The Region is continually trying new species and varieties in controlled trials to identify additional species for the lists.

Top Performing Street Tree Species

The Regional Municipality of York has developed a list of "Top Performing Street Tree Species" based on an extensive literature review, results of recent street tree health assessments and anecdotal records of species performance in Regional road allowances.

The following list represents species which have desirable characteristics and are tolerant of the harsh growing environment present along Regional roads. While being sensitive to species diversity, this list has been developed to ensure that trees planted meet performance expectations and achieve the expected benefits for Region residents. These species will form the majority of species planted within Regional road allowances.

At a minimum, 75% of trees planted along Regional roads will come from the Region's top performing street tree species list. In road side locations where conditions are particularly harsh, up to 100% of species planted may come from the top performing street tree species list.

Table A1: Top Performing Small Form (Hydro Acceptable) Species List		
Species Name	Native ²	Characteristics
Shubert cherry (Prunus virginiana 'Shubert') 1	Yes	 Very susceptible to black knot, requires annual pruning to control fungus Prone to suckering from base of tree
Ivory silk lilac (Syringa reticulata)	No	 Showy lilac-like blooms in early summer, followed by seed capsules that persist on the tree Fairly pest and disease resistant

Table A2: Top Performing Full Form Species List			
Species Name	Native ²	Characteristics	
Silver maple (Acer saccharinum) ¹	Yes	Develops large crown, therefore plant in locations with adequate space	
Ohio Buckeye (Aesculus glabra) ¹	Yes	 Showy flower spikes followed by seed husks covered in soft spines Less susceptible to leaf scorch and leaf blotch than horsechestnut 	
Horsechestnut (Aesculus hippocastanum) ¹	No	 Showy flower spikes, less seed production than Ohio buckeye, seed husks covered in soft spines Susceptible to leaf scorch and leaf blotch 	
Honeylocust (Gleditsia triacanthos var. inermis)	Yes	 Small leaves provide a filtered shade Can be susceptible to defoliation by leafhoppers Acceptable cultivars for Regional roads include: Shademaster 	
Kentucky coffee tree (Gymnocladus dioicus) ¹	Yes	 Coarse branching structure, large double-compound leaves with small leaflets Dioecious tree with male and female plants, male tree preferred 	

Notes:

¹ Spring planting only

² A native tree is defined as a tree whose natural range is within Ontario and/or the northern U.S lake states.

Appendix B: Region of York Notable Street Tree Species for Select Planting Sites

The Regional Municipality of York has developed a list of "Notable Street Tree Species for Select Planting Sites" based on an extensive literature review, results of recent street tree health assessments and anecdotal records of species performance in Regional road allowances.

This list represents species which have many desirable characteristics and tolerances, but are sensitive to specific environmental conditions (exposure to prevailing winds, de-icing salt, etc,). Their use is limited to specific sites where the environmental conditions are ideal for their initial survival and long term performance. These species will form a minor component of species planted within Regional road allowances.

The Region has developed a series of street tree species fact sheets that provide additional information on many of these species. These are available upon request from the Region.

Table B1: Notable Small Form (Hydro Acceptable) Species List			
Species Name	Native ²	ative ² Characteristics	
Hedge maple (Acer camprestre)	No	Sensitive to desiccation from winter winds. Use in locations sheltered from prevailing winds.	
Ornamental pear (Pyrus calleryana) ¹	No	Sensitive to desiccation from winter winds. Use in locations sheltered from prevailing winds. Acceptable cultivars for Regional roads include: Chanticleer Pear	
Columnar Norway maple (Acer platanoides 'Columnare')	No Invasive	Species suitable for planting adjacent to overhead hydro due to its narrow width. Must be planted a minimum of five (5) metres from overhead hydro	
English pyramidal oak (Quercus robur 'fastigiata') ¹	No	 Species suitable for planting adjacent to overhead hydro due to its narrow width. Must be planted a minimum of five (5) metres from overhead hydro Should always be planted behind sidewalk / pedestrian zone 	

Notes:

¹ Spring planting only

² A native tree is defined as a tree whose natural range is within Ontario and/or the northern U.S lake states.

Table B2: Notable Full Form Species List			
Species Name	Native ²	Characteristics	
Norway maple (Acer platanoides)	No Invasive	 Develops large crown, therefore plant in locations with adequate space. This species is invasive. Although some of the cultivars are less invasive, it is not to be planted near natural areas. 	
Autumn Blaze maple (Acer x freemanii 'Autumn Blaze') ¹	Yes	Sensitive to desiccation from winter winds. Use in locations sheltered from prevailing winds.	
Hackberry (Celtis occidentalis) ¹	Yes	 Sensitive to de-icing salts (airborne spray). Use in locations where exposure to salt spray will be minimized, e.g. wide boulevards (6 m +) on the north and west sides of roads. 	
Swamp white oak (Quercus bicolor) 1	Yes	Of the oak species, this has shown the greatest tolerance to Regional road conditions. Still considered sensitive to de-icing salts (airborne spray). Use in locations where exposure to salt spray will be minimized, e.g. wide boulevards (6 m+) on the north and west sides of roads.	
Bur oak (Quercus macrocarpa)1	Yes	Has shown tolerance to Regional road conditions. Still considered sensitive to de-icing salts (airborne spray). Use in locations where exposure to salt spray will be minimized, e.g. wide boulevards (6 m+) on north and west sides of roads.	
Littleleaf linden (Tilia cordata)	No	 Sensitive to desiccation from winter winds and de-icing salt. Plant in locations were exposure to salt spray will be minimized, e.g. wide boulevards (6 m+) on the north & west sides of roads and in a location sheltered from prevailing winds. Acceptable cultivars for Regional roads include: Glenleven and Greenspire. 	
Accolade elm (Ulmus japonica x Ulmus wilsoniana)	No	Initial plantings of this species have shown tolerance to the growing conditions on Regional road allowances. Experience with this species is limited and it should be used in limited quantities until further evaluation of its performance is completed.	

	Table B2: Notable Full Form Species List (Cont'd)			
Species Name	Native ²	Characteristics		
Colorado spruce (Picea pungens) ¹	No	 Sensitive to desiccation from winter winds and de-icing salt. Plant a minimum of 6 m from edge of road, and preferably in a sheltered location. Should always be planted behind sidewalk / pedestrian zone. Susceptible to yellow-headed spruce sawfly defoliation. 		
White spruce (Picea glauca) ¹	Yes	 More sensitive to desiccation from winter winds and de-icing salt than Colorado or Norway spruces. Plant a minimum of 6 m from edge of road, and preferably in a sheltered location. Can be susceptible to yellow-headed spruce sawfly defoliation. 		
Norway spruce (Picea abies) ¹	No	 Sensitive to desiccation from winter winds and de-icing salt. Plant a minimum of 6 m from edge of road, and preferably in a sheltered location. Should always be planted behind sidewalk / pedestrian zone. Fairly pest and disease resistant. 		
Austrian pine (Pinus nigra) 1	No	 Sensitive to desiccation from winter winds and de-icing salt. Plant a minimum of 6 m from edge of road, and preferably in a sheltered location. Should always be planted behind sidewalk / pedestrian zone. Susceptible to Diplodia, blight, select locations with good air flow and avoid mass plantings of this tree. 		

Notes:

¹ Spring planting only

² A native tree is defined as a tree whose natural range is within Ontario and/or the northern U.S lake states.

Appendix C: City of Vaughan Tree + Plant Species List

Table C1: Coniferous Trees (WB typical)				
Species Name	Common Name	Size	Notes	
Abies alba	Silver Fir	150 to 300cm ht.		
Abies balsamea	Balsam Fir	150 to 300cm ht.		
Abies concolor	White Fir	150 to 300cm ht.		
Juniperus virginiana	Eastern Red Cedar	150 to 300cm ht.		
Larix larcinia	American Larch	150 to 300cm ht.		
Picea abies	Norwary Spruce	150 to 300cm ht.		
Picea glauca	White Spruce	150 to 300cm ht.		
Picea omorika	Serbian Spruce	150 to 300cm ht.		
Picea pungens	Colorado Spruce	150 to 300cm ht.	(limit use due to Y.H. Sawfly)	
Picea pungens	Colorado Blue Spruce	150 to 300cm ht.	(limit use due to Y.H. Sawfly)	
Picea pungens 'Fat Albert'	Fat Albert Spruce	150 to 200cm ht.		
Pinus nigra	Austrian Pine	250cm ht.	(limit use due to Diploidia)	
Pinus resinosa	Red Pine	175 to 300cm ht.		
Pinus strobus	Eastern White Pine	175 to 300cm ht.		
Pinus sylvestris	Scots Pine	200 to 300cm ht.		
Pseudotsuga menziesii	Douglas Fir	175 to 300cm ht.		
Thuja occidentalis	Eastern White Cedar	150 to 200cm ht.		
Tsuga canadensis	Eastern Hemlock	175 to 200cm ht.	limit to protected, moist loc.	

Tabl	Table C2: Deciduous Trees (60 mm cal WB typical)				
Species Name	Common Name	Size	Notes		
Acer griseum	Paperback Maple	50mm cal.	Sheltered location		
Acer plataniodes 'Columnar'	Columnar Maple	60mm cal. Typical	limit use		
Acer plataniodes 'Crimson King'	Crimson King Maple	60mm cal. Typical	limit use		
Acer platanoides - 'Royal Red.'	Royal Red Maple	60mm cal. Typical	limit use		
Acer rubrum	Red Maple	50 to 70mm cal.	avoid high pH, clay soils		
Acer rubrum 'Autumn Spire'	Autumn Spire Maple	60mm cal. Typical			
Acer rubrum 'Karpick'	Karpick Maple	60mm cal. Typical			
Acer rubrum 'Red Sunset'	Red Sunset Maple	60mm cal. Typical			
Acer saccharinum	Silver Maple	60mm cal. Typical			
Acer saccharum	Sugar Maple	60mm cal. Typical	requires large root zone		
Acer spicatum	Mountain Maple	200 cm ht.			
Acer tataricum	Tatarian Maple	60mm cal. Typical			
Acer x freemanii	Swamp Maple	60mm cal. Typical	avoid overplanting		
Acer x freemanii 'Autumn Blaze'	Autumn Blaze Maple	60mm cal. Typical			
Acer x freemanii 'Firefall'	Firefall Maple	60mm cal. Typical			
Acer x freemanii 'Jeffersred'	Autumn Blaze Maple	60mm cal. Typical			
Aesculus carnea 'Briotii'	Red horse-chestnut	60mm cal. Typical			
Aesculus glabra	Ohio Buckeye	60mm cal. Typical			
Aesculus hippocastanum	Horse-chestnut	60mm cal. Typical			
Aesculus hippocastanum 'Baumannii'	Baumann's Horse Chestnut	60mm cal. Typical			
Alnus incana ssp. Rugosa	Speckled Alder	125cm ht.			
Amelanchier canadensis	Serviceberry	250cm ht. multi stem or 45 to 60mm cal			
Amelanchier x grandiflora	Serviceberry	45 to 60mm cal.			
Amerlanchier arborea	Downy Serviceberry	45 to 60mm cal.			

Table C2: D	Table C2: Deciduous Trees (60 mm cal WB typical) (Cont'd)			
Species Name	Common Name	Size	Notes	
Betula alleghaniensis	Yellow Birch	50 to 60mm cal or could be multistem and by Ht. 250cm		
Betula papyrifera	Paper Birch	50 to 60mm cal		
Carpinus betulus 'fastigiata'	Pyramidal European Hornbeam	50 to 60mm cal		
Carpinus caroliniana	Blue Beech	50 to 60mm cal		
Carya Cordiformis	Bittenut Hickory	or by 250cm ht.		
Catalpa speciosa	Northern Catalpa	60mm cal. Typical		
Celtis occidentalis	Hackberry	50 to 60mm cal		
Cercidiphyllum japonicum	Katsura	60mm cal. Typical	protected locations only	
Cercis canadensis	Eastern Redbud	45 to 60mm cal	protected locations only	
Eucommia ulmoides	Hardy rubber tree	60mm cal. Typical		
Fagus grandiflora	American Beech	60mm cal. Typical		
Fagus sylvatica "Dawyck Purple"	Dawyck Purple Beech	60mm cal. Typical		
Gingko biloba	Maidenhair Tree	60 to 70mm cal.		
Gleditsia triacanthos inermis	Thornless Honeylocust	60 to 80mm cal.		
Gleditsia triacanthos inermis 'Shademaster'	Shademaster Honeylocust	60 to 70mm cal.		
Gleditsia triacanthos inermis 'Skyline'	Skyline Honeylocust	60 to 70mm cal.		
Gleditsia tricanthos Var. inermis 'Ruby Lace'	Ruby Lace Honey Locust	60 to 70mm cal.		
Gleditsia tricanthos Var. inermis 'Suncole'	Suncole Honey Locust	60 to 70mm cal.		
Gymnocladus dioica	Kentucky Coffee Tree	60mm cal. Typical		
Juglans nigra	Black Walnut	60mm cal. Typical		
Liriodendron tulipifera	Tulip Tree	60mm cal. Typical		
Malus 'Royalty'	Royalty Crabapple	45 to 60mm cal	limit use	
Ostrya virginiana	Ironwood/Hop Hornbeam	60mm cal. Typical		
Plantanus occidentalis	Sycamore	60mm cal. Typical		

Table C2: Deciduous Trees (60 mm cal WB typical) (Cont'd)			
Species Name	Common Name	Size	Notes
Platanus acerfolia 'Bloodgood'	Bloodgood London Plane Tree	60mm cal. Typical	
Populus balsamifera	Balsam Poplar	45 to 60mm cal	
Populus nigra var Betulifolia 'Italica'	Lombardy Poplars	60mm cal. Typical	limit use
Populus grandidentata	Big-Toothed Aspen	60mm cal. Typical	
Populus tremuloides	Trembling Aspen	60mm cal. Typical	
Prunus serrulata 'Kwanzan'	Kwanzan Ornamental Cherry	45 to 60mm cal	
Pyrus calleryana 'Aristocrat''	Aristocrat Ornamental Pear	45 to 60mm cal	
Pyrus calleryana 'Chanticleer'	Chanticleer Pear	45 to 60mm cal	
Pyrus calleryana 'Glen's Form'	Glen's Form Ornamental Pear	45 to 60mm cal	
Pyrus calleryana 'Redspire'	Redspire Ornamental Pear	45 to 60mm cal	
Pyrus colleryano Capitol	Capitol Ornamental Pear	45 to 60mm cal	
Quercus alba	White Oak	60 to 70mm cal.	
Quercus bicolor	Swamp White Oak	60 to 70mm cal.	
Quercus macrocarpa	Bur Oak	60 to 70mm cal.	
Quercus robur	English Oak	60 to 70mm cal.	
Quercus robur 'Fastigiata'	Pyramidal English Oak	50 to 60mm cal.	
Quercus rubra	Red Oak	60 to 70mm cal.	
Salix alba 'Tristis'	Golden Weeping Willow	60mm cal. Typical	
Sorbus aucuparia	Mountain Ash	60mm cal. Typical	limit use- Fire blight
Syrinqa reticulota 'Ivory Silk'	Ivory Silk Tree Lilac	45 to 60mm cal	
Tilia americana	Basswood	60 to 80mm cal.	
Tilia americana 'Redmond'	Redmond Basswood	60mm cal. Typical	
Tilia cordata	Little Leaf Linden	60mm cal. Typical	
Tilia cordata 'Glenleven'	Glenleven Linden	60mm cal. Typical	
Tilia cordata 'Greenspire'	Greenspire Linden	60mm cal. Typical	
Ulmus americana cultivar 'Jefferson'	Jefferson Elm	60mm cal. Typical	
Ulmus 'pioneer'	Pioneer Elm	60mm cal. Typical	

Table C3: Shrubs (potted typical)			
Species Name	Common Name	Size	Notes
Amelanchier arborea	Downy Serviceberry	3 gal pot to 200cm ht WB	
Amelanchier canadensis	Serviceberry	3 gal pot to 200cm ht WB	
Amelanchier laevis	Alleghany Serviceberry	3 gal pot to 200cm ht WB	
Amelanchier x alnifolia	Saskatoon Serviceberry	3 gal pot to 200cm ht WB	
Berberis thunbergii 'Rose Glow'	Rose Glow Barberry	50 cm	
Comus sericea	Red Osier Dogwood	100cm ht typical but ranges from live stakes up	
Cornus alba ' Elegantissima'	Silver Edge Dogwood	80 to 100 cm ht.	
Cornus alternafolia	Alternate-leaved Dogwood/ Pagoda	60 to 100cm ht.	
Cornus racemosa	Gray Dogwood	live stakes to 100cm ht.	
Euonymus elatus Coloratus	Dwarf Winged Burning Bush	50cm ht	avoid overplanting
Euonymus fortunei	Winter creeper	50cm spr.	
Euonymus fortunei 'Sarcoxie'	Sarcoxie Euonymus	60cm spr.	
Fothergila major Mount Airy'	Mount Airy: Fothergilla	50cm spr.	
Hamamelis virginiana	Witch Hazel	3 gal. to 100cm ht.	
Hamamelis x intermedia 'Arnold's Promise'	Arnold's Promise Witch Hazel	3 gal. to 100cm ht.	
Hydrange macrophylla 'Bialmer'	Endless Summer Hydrangea	50cm	
Junierus x media 'Old Gold'	Old Gold Juniper	40 to 60 cm spr.	
Juniperus chinensis "var. sargentii Viridis"	Green Sargent Juniper	40 to 60 cm spr.	
Juniperus sabina 'Tamariscifolia'	Tamarix Juniper	40 to 60 cm spr.	
Juniperus squamata 'Holger'	Holger Juniper	40 to 60 cm spr.	
Juniperus x media 'Old Gold	Old Gold Juniper	40 to 60 cm spr.	
Lindera benzoin	Spicebush	50cm ht.	
Myrica gale	Sweet Gale	50cm ht.	

Table C3: Shrubs (potted typical) (Cont'd)			
Species Name	Common Name	Size	Notes
Physocarpus opulifolius	Common Ninebark	80cm ht.	
Physocarpus opulifolius "Dart's Gold"	Darts Gold Ninebark	80cm ht.	
Pinus mugo 'Pumilia	Dwarf Mugho Pine	60cm spr.	
Potentilla fruticosa	Shrub Cinquefoil	50 to 60cm ht.	
Potentilla fruticosa 'Red Ace'	Red Ace Potentilla	50 to 60cm ht.	
Rhus aromatica	Fragrant Sumac	1 gal to 60cm ht	
Rhus typhina	Staghorn Sumac	80 cm spr.	
Ribes americanum	Wild Black Currant	50cm ht.	
Ribes aureum	Golden Currant	3 gal.	
Rosa woodsii	Woods Rose	40cm ht.	
Rubus odoratus	Flowering Raspberry	2 gal	
Salix bebbiana	Bebbs Willow	live stakes to 80cm ht.	
Salix discolor	Pussy Willow	live stakes to 80cm ht.	
Sambucus canadensis	American Elder	50 to 80cm ht. (2-3 gal typical)	
Spiraea alba	Meadowsweet	2 gal	
Spiraea bumalda "Anthony Waterer"	Anthony Waterer Spirea	2 gal to 60 cm ht.	
Spiraea japonica 'Little Princess'	Little Pincess Spirea	2 gal to 60 cm ht.	
Spiraea nipponica 'Snowmound'	Snowmound Spirea	2 gal to 60 cm ht.	
Spirea japonica 'Goldflame'	Spirea Goldflame	2 gal to 60 cm ht.	
Symphoricarpos albus	Snowberry	2 gal to 60 cm ht.	
Syringa reticulata	Common Lilac (3 gal. pot)	3 gal	
Taxus x media 'Citation'	Citation Yew	50cm ht	well drained areas only
Viburnum lentago	Nannyberry	60 to 80 cm ht.	

Table C4: Perennials (1 gal typical except in the case of naturalization and for larger impact use of 2 gal)			
Species Name	Common Name	Size	Notes
Acorus gramineus 'Oborozuki'	Sweet Flag	4" pot to 1 gal	
Allium aflatunense	Flowering Onion BULB	blub or potted depending on season	
Asclepias incarnata	Swamp Milkweed	4" pot to 1 gal	
Aster cordifolius	Heart-Leaved Aster	4" pot to 1 gal	
Aster Novae-angliae	New England Aster	4" pot to 1 gal	
Bouteloua gracilis	Mosquito Grass	4" pot to 1 gal	
Calamagrostis acutiflora	Feather Reed Grass	1 gal typical	
Calamagrostis acutiflora 'Karl Foerster'	Karl Foerster Feather Reed Grass	1 gal typical	
Calamagrostis brachytricha	Korean Feather Reed Grass	1 gal typical	
Calamagrostis canadensis	Canada Bluejoint Grass	1 gal typical	
Calamagrostis x acutiflora 'Overdam'	Variegated Reed Grass	1 gal typical	
Calamagrostis x acutifolia 'Karl Foerster'	Feather Reed Grass	1 gal typical	
Calamoqrostis x ocutifolio Stricto'	Feather Reed Grass	1 gal typical	
Campanula carpatica	Carpathian bellflower	4" pot to 1 gal	
Carex greyi	Morning Star Sedge	4" pot to 1 gal	
Carex muskingumensis	Palm Sedge Grass	4" pot to 1 gal	
Carex pensylvanica	Pennsylvania Sedge	4" pot to 1 gal	
Carex stricta	Tussock Sedge	4" pot to 1 gal	
Carex vulpinoidea	Fox Sedge	4" pot to 1 gal	
Deschampsia cespitosa	Tufted Hair Grass	1 gal typical	
Echinachea or Rudbeckia	Little Angel Coneflower	1 gal typical	
Eupatorium	Spotted Joe Pye Weed	4" pot to 1 gal	
Eupatorium maculatum	Joe Pye Weed	4" pot to 1 gal	
Festuca cinerea "Elijah Blue"	Elijah Blue fescue	1 gal typical	
Festuca glauca 'Boulder Blue"	Boulder Blue Fescue	1 gal typical	
Geranium maculatum	Wood Geranium	4" pot to 1 gal	
Glyceria Striata / Fowl Manna Grass	Fowl Manna Grass	4" pot to 1 gal	

Table C4: Perennials (Cont'd) (1 gal typical except in the case of naturalization and for larger impact use of 2 gal)				
Species Name	Common Name	Size	Notes	
Helictotrichon "Sapphire"	Sapphire Blue Oat Grass	1 gal typical		
Hemerocallis	Daylily	1 gal typical		
Hemerocallis 'Magnificent Rainbow'	Magnificent Rainbow Daylily	1 gal typical		
Hemerocallis 'Stella D'Oro'	Stella D'oro Daylily	1 gal typical		
Hemerocallis 'fulva'	Tawny Daylily	1 gal typical		
Hosta 'Hadspen Blue'	Hadspen Blue Hosta	1 gal typical		
Hosta 'Sum and Substance'	Sum and Substance Hosta	1 gal typical		
Hypericum ascyron	Great St.John's Wort	1 gal typical		
Imperata cylindrical 'Red Baron'	Japanese Blood Grass	1 gal typical	use with caution	
Iris versicolor	Blue Flag Iris	4" pot to 1 gal		
Lavandula angustifolia 'Mundstead strain'	Munstead Lavender	1 gal typical	use with caution	
Liatris spicata	Dense Blazing Star	1 gal typical		
Lilium michiganense	Michigan Lily	4" pot		
Lobelia siphilitica	Blue Cardinal Flower	1 gal typical		
Matteucia struthiopteris	Ostrich Fern	1 gal typical		
Miscanthus sinensis 'pupurascens'	Flame Grass	1 gal typical		
Miscanthus sinensis 'Gracillimus'	Maiden grass	1 gal typical		
Monarda fistulosa	Wild Bee Balm	1 gal typical	use with caution- powdery mildew	
Onoclea sensibilis	Sensitive Fern	1 gal typical		
Panicum virgatum	Switch Grass	1 gal typical		
Panicum virgatum 'Cloud Nine'	Cloud Nine Switch Grass	1 gal typical		
Panicum virgatum var	Red Switch Grass	1 gal typical		
Pennisetum alopecuroides	Fountain Grass	1 gal typical		
Perovskia atriplicifolia	Russian Sage	1 gal typical		
Festuca glauca 'Boulder Blue"	Boulder Blue Fescue	1 gal typical		
Perovskia atriplicifolia 'Little Spire'	Little Spire Russian Sage	1 gal typical		
Ratibida pinnata	Grey-headed Coneflower	1 gal typical		

Table C4: Perennials (Cont'd) (1 gal typical except in the case of naturalization and for larger impact use of 2 gal)			
Species Name	Common Name	Size	Notes
Rudbeckia fulgida 'Goldsturm'	Goldstrum Black Eyed Susan Coneflower	1 gal typical	
Rudbeckia hirta	Black Eyed Susan	1 gal typical	
Sagittaria latifolia	Common Arrowhead	plug or 4" pot	
Salvia verticillata 'Purple Rain'	Purple Rain Salvia	1 gal typical	
Schizachyrium (or Andropogon) scoparium	Little Bluestem	1 gal typical	
Scirpus validus	Soft-stemmed Bullrush	plug or 4" pot	
Sedum kamitschaticum	Russian Stonecrop	4" pot to 1 gal	
Sedum x 'Autumn Joy'	Autumn Joy Sedum	1 gal typical	
Solidago rigida	Stiff Goldenrod	plug or 4" pot	
Sparganium emersum	Green Bur-reed	plug or 4" pot	
Typha latifolia	Cattail	plug or 4" pot	
Verbena hastata	Blue Vervain	4" pot	
Vinca minor	Periwinkle	4" pot	
Viola sororia	Common Blue Violet	4" pot	

Appendix D: VMC Planting Palette

The Species Lists provided below reflect species' nativity and salt and drought tolerance; however, pollution and inundation tolerance also must be considered when choosing species for roadside stormwater management facilities.

Table D1: Coniferous Trees (Suitable for use within the Boundary Forest)			
Species Name	Common Name	Native	Notes
Abies balsamea	Balsam Fir	yes	Salt intolerant - use in inner areas of Buffer Forest and Parks only
Chamaecyparis nootkatensis	Nootka Cypress	yes	Native to Canada
Juniperus virginiana	Eastern Red Cedar	yes	
Larix laricina	Larch	yes	Salt intolerant - use in inner areas of Buffer Forest and Parks only
Picea abies	Norway Spruce	no	
Picea glauca	White Spruce	yes	Salt intolerant - use in inner areas of Buffer Forest and Parks only
Picea omorika	Serbian Spruce	no	
Picea pungens	Colorado Spruce	no	
Pinus banksiana	Jack Pine	yes	Salt intolerant - use in inner areas of Buffer Forest and Parks only
Pinus nigra	Austrian Pine	no	limit use due to Diplodia
Pinus parviflora	Japanese White Pine	no	
Pinus ponderosa	Ponderosa Pine	no	
Pinus resinosa	Red Pine	yes	Salt intolerant - use in inner areas of Buffer Forest and Parks only
Pinus strobus	White Pine	yes	Salt intolerant - use in inner areas of Buffer Forest and Parks only
Pinus thunbergii	Japanese Black Pine	no	
Platycladus orientalis	Oriental arborvitae	no	
Taxodium distichum	Bald Cypress	no	
Thuja occidentalis	White Cedar	yes	Salt intolerant - use in inner areas of Buffer Forest and Parks only
Tsuga canadensis	Hemlock	yes	Use in protected areas only

Table D2: Large Deciduous Trees (Salt and Drought Tolerant)			
Species Name	Common Name	Native	Notes
Carya cordiformis	Bitternut Hickory	yes	
Catalpa speciosa	Northern Catalpa	no	
Corylus colurna	Turkish Hazel	no	
Eucommia ulmoide	Hardy Rubber Tree	no	
Gingko biloba	Maidenhair Tree	no	
Gleditsia triacanthos	Honey Locust	no	
Gymnocladus dioicus	Kentucky Coffeetree	yes	
Juglans cinerea	Butternut	yes	
Juglans nigra	Black Walnut	yes	
Platanus occidentalis	Sycamore	yes	
Platanus x acerfolia	London Plane Tree	no	
Prunus serotina	Black Cherry	yes	
Quercus acutissima	Sawtooth Oak	no	
Quercus alba	White Oak	yes	
Quercus bicolor	Swamp White Oak	yes	
Quercus macrocarpa	Bur Oak	yes	
Quercus robur	English Oak	no	
Quercus rubra	Red Oak	yes	Quercus rubra (Northern Red Oak) may also be used
Salix amygdaloides	Peachleaf Willow	yes	
Tilia cordata	Little Leaf Linden	yes	
Zelkova serrata	Japanese Zelkova	no	

Table D3: Small Deciduous Trees			
Species Name	Common Name	Native	Notes
Alnus glutinosa	Black Alder	no	Salt and drought tolerant
Amelanchier canadensis	Serviceberry	yes	Salt and drought tolerant
Amelanchier laevis	Downy Serviceberry	yes	Salt and drought tolerant
Amelanchier x grandiflora	Apple Serviceberry	no	Salt and drought tolerant
Betula nigra	River Birch	yes	Salt and drought tolerant
Celtis occidentalis	Hackberry	yes	Salt and drought tolerant
Cercis canadensis	Redbud	yes	Salt and drought tolerant
Cercidiphyllum japonicum	Katsuratree	no	Salt and drought tolerant
Cornus kousa	Kousa Dogwood	no	Salt and drought tolerant
Cornus mas	Cornelian Dogwood	no	Salt and drought tolerant
Koelreuteria paniculata	Goldenraintree	no	Salt and drought tolerant
Magnolia x loebneri 'Merril'	Merrill Magnolia	no	Salt and drought tolerant
Malus	Crabapple	no	Salt and drought tolerant
Phellodendron amurense	Amur Corktree	no	Salt and drought tolerant
Populus deltoides	Cottonwood	yes	Pioneer species, use for Edge Forest
Populus grandidentata	Largetooth Aspen	yes	Pioneer species, use for Edge Forest
Populus tremuloides	Trembling Aspen	yes	Pioneer species, use for Edge Forest
Prunus	Cherry, Plum	no	Salt and drought tolerant
Prunus cerasifera	Purple Leaf Plum	no	Salt and drought tolerant
Prunus serrulata	Japanese Cherry	no	Salt and drought tolerant
Pyrus calleryana	Callery Pear	no	Salt and drought tolerant
Robinia pseudoacacia	Black Locust	yes	Pioneer species, use for Edge Forest
Sassafras albidium	Sassafras	yes	Salt and drought tolerant
Sorbus acuparia	European Mountain Ash	no	Invasive, salt and drought tolerant
Sorbus x thuringiaca	Oakleaf Mountain Ash	no	Salt and drought tolerant
Styphnolobium japonicum	Japanese Pagoda Tree	no	Salt and drought tolerant
Syringa reticulata	Japanese Tree Lilac	no	Invasive, salt and drought tolerant

Table D4: Shrubs for Roadside Planting (Salt and Drought Tolerant)				
Species Name	Common Name	Native	Notes	
Amelanchier laevis	Allegheny Serviceberry	yes		
A. sanguinea	Dwarf Juneberry	yes		
A. spicata	Shadbush Serviceberry	yes		
A. x alnifolia	Saskatoon Serviceberry	yes		
Aronia melanocarpa	Black Chokeberry	yes		
Buxus	Boxwood	no		
Cephalanthus occidentalis	Buttonbush	yes		
Cornus foemina	Gray Dogwood	yes		
Cotoneaster	Cotoneaster	no		
Forsythia intemedia	Forsythia	no		
Hypericum kalmianum	Shrubby St. Johns-Wort	yes		
Juniperus communus	Common Juniper	yes		
Juniperus horizontalis	Creeping Juniper	yes		
Lindera benzoin	Spicebush	yes		
Mahonia aquifolium	Oregon Grape	no		
Myrica pensylvanica	Bayberry	yes		
Physocarpus opulifolius	Eastern Ninebark	yes		
Pinus mugo	Mugo Pine	no		
Potentilla fruticosa	Shrubby Cinquefoil	yes		
Prunus x cistena	Purple-Leaf Sandcherry	no		
Prunus pennsylvanica	Pin Cherry	yes		
Prunus pumila	Sand Cherry	yes		
Prunus virginiana	Chokecherry	yes		
Rhus aromatica	Fragrant Sumac	yes		
Rhus glabra	Smooth Sumac	yes		
Rhus typhina	Staghorn Sumac	yes		
Ribes alpinum	Alpine Currant	no		
Rosa rugosa	Japanese Rose	no	Invasive, do not use within 100m of a natural area or Blue Street	
Rubus idaeus	Red Raspberry	yes		
Rubus odoratus	Purple Flowering Raspberry	yes		

Table D4: Shrubs for Roadside Planting (Salt and Drought Tolerant) (Cont'd)			
Species Name	Common Name	Native	Notes
Salix discolor	Pussy Willow	yes	
Salix exigua	Sandbar Willow	yes	
Sambucus canadensis	Elderberry	yes	
Sambucus racemosa	Red Elderberry	yes	
Shepherdia canadensis	Buffaloberry	yes	
Spiraea japonica	Japanese Spiraea	no	
Symphoricarpos alba	Western Snowberry	no	Invasive, do not use within 100m of a natural area or Blue Street
Viburnum dentatum	Arrowwood	yes	
Viburnum rafinesquianum	Downy Arrowwood	yes	

Table D5: Groundcovers for Roadside Planting (Salt and Drought Tolerant)			
Species Name	Common Name	Native	Notes
Ajuga	Bugleweed	no	Invasive, do not use within 100m of a natural area or Blue Street
Antennaria spp.	Pussytoes	yes	
Arctostaphylos uva-ursi	Bearberry	yes	
Cerastium arvense ssp. strictum	Field Chickweed	yes	
Cerastium tomentosum	Snow-in-Summer	yes	
Fragaria virginiana ssp. virginiana	Common Strawberry	yes	
Thymus serphyllum	Mother-of-Thyme	no	Invasive, do not use within 100m of a natural area or Blue Street
Waldsteinia fragarioides	Barren Strawberry	yes	

Table D6: Perennials for Roadside Planting (Salt and Drought Tolerant)			
Species Name	Common Name	Native	Notes
Achillea millefolium	Common Yarrow	yes	
Agastache 'Black Adder'	Black Adder Hyssop	no	
Agastache rupestris	Orange Flare Hyssop	no	
Alchemilla mollis	Lady's Mantle	no	
Aquilegia canadensis	Wild Columbine	yes	
Armeria maritima	Sea Thrift	no	
Artemisia schmidtiana	Artemesia	no	
Asclepias incarnata	Swamp Milkweed	yes	
Asclepias tuberosa	Butterfly Milkweed	yes	
Baptisia alba	White Wild Indigo	no	
Baptisia australis	False Indigo	no	
Bergenia	Bergenia	no	
Boltonia asteroides	Boltonia, False Aster	no	
Brunerra macrophylla	Siberian Bugloss	no	
Coreopsis lanceolata	Lance-leaved Coreopsis	yes	
Coreopsis rosea	Pink-flowered Tickseed	no	
Echinacea purpurea	Eastern Purple Coneflower	no	
Epilobium coloratum	Purple-leaf Willow-herb	yes	
Epimedium	Barrenwort	no	
Erigeron pulchellus	Robin's Plantain Fleabane	yes	
Eupatorium maculatum	Joe Pye Weed	yes	
Euthamia graminifolia	Flat-top Goldentop	yes	
Gaillardia aristata	Great Blanket-flower	no	
Geranium 'Rozanne'	Rozeanne Geranium	no	
Geum triflorum	Prairie Smoke	yes	
Helianthus divaricatus	Woodland Sunflower	yes	
Helianthus strumosus	Pale-leaf Sunflower	yes	
Helianthus tuberosus	Jerusalem Artichoke	yes	
Heuchera 'Marmalade'	Coralbells	no	
Iberis sempervirens	Candytuft	no	
Lavandula angustifolia	Lavender	no	

Table D6: Perennials	s for Roadside Planting (Salt and Drought	Tolerant) (Cont'd)
Species Name	Common Name	Native	Notes
Lespedeza capitata	Round-head Bush-clover	yes	
Leucanthemum	Shasta Daisy	no	
Lysimachia ciliata	Fringed Loosestrife	yes	
Monarda fistulosa	Wild Bergamot, Bee-balm	yes	
Nepeta racemosa	Catmint	no	
Opuntia fragilis	Spreading Prickly-Pear	yes	
Packera paupercula	Balsam Ragwort	yes	
Penstemon digitalis	Foxglove, Beardtongue	yes	
Potentilla anserina	Silverweed	yes	
Rudbeckia hirta	Black-Eyed Susan	yes	
Rudbeckia laciniata	Green-Headed or Cut-leaf Coneflower	yes	
Sedum spectabile	Sedum	no	
Sisyrinchium montanum	Strict Blue-eyed-grass	yes	
Solidago altissima	Tall Goldenrod	yes	
Solidago canadensis	Canada Goldenrod	yes	
Solidago flexicaulis	Zig-zag Goldenrod	yes	
Solidago nemoralis	Grey Goldenrod	yes	
Stachys byzantina	Lambs' Ears	no	
Symphyotrichum cordifolium	Heart-leaved Aster	yes	
S. ericoides	White Heath Aster	yes	
S. lanceolatum	Panicled Aster	yes	
S. novae-angliae	New England Aster	yes	
S. oolentangiense	Sky-blue Aster	yes	
Thalictrum pubescens	Tall Meadow-Rue	yes	
Trichostema brachiatum	False Pennyroyal	yes	
Verbena stricta	Hoary Vervain	yes	
Verbena urticifolia	White Vervain	yes	
Veronicastrum virginicum	Culver's-root	yes	
Yucca filamentosa	Narrow-Leaved Yucca	no	
Zizia aurea	Common Alexanders	yes	

Table D7: Grasses and Sedges for Roadside Planting (Salt and Drought Tolerant)				
Species Name	Common Name	Native	Notes	
Andropogon gerardii	Big Bluestem	yes		
Bromus latiglumis	Broad-glumed Brome	yes		
Calamagrostis acutiflora 'Karl Foerster'	Karl Foerster Feather Reed Grass	no		
Carex atherodes	Awned Sedge	yes		
Carex brevior	Brevior Sedge	yes		
Carex pennsylvanica	Pennsylvania Sedge	yes		
Chasmanthium latifolium	Northern Sea Oats	yes		
Danthonia spicata	Poverty Oatgrass	yes		
Deschampsia caespitosa	Tufted Hair Grass	yes		
Elymus canadensis	Canada Wild-rye	yes		
Elymus riparius	River Wild-rye	yes		
Elymus virginicus	Virginia Wild-rye	yes		
Festuca cinerea "Elijah Blue"	Elijah Blue Fescue	no		
Festuca glauca 'Boulder Blue"	Boulder Blue Fescue	no		
Festuca ovina 'Elijah Blue'	Elijah Blue Fescue	no		
Helictotrichon sempervirens	Blue Oat Grass	no		
Juncus tenuis	Path Rush	yes		
Miscanthus sinensis 'Gracillimus'	Maiden grass	no	Invasive, do not use within 100m of a natural area or Blue Street	
Miscanthus sinensis 'pupurascens'	Flame Grass	no	Invasive, do not use within 100m of a natural area or Blue Street	
Miscanthus sinensis	Morning Light	no		
'Morning Light'	Maiden Grass	no	Invasive, do not use within 100m of a natural area or Blue Street	
Muhlenbergia mexicana	Mexican Muhly	yes		
Schizachyrium scoparium	Little Bluestem	yes		
Scirpus cyperinus	Cottongrass Bulrush	yes		
Sorghastrum nutans	Yellow Indian-grass	yes		
Spartina pectinata	Prairie Cordgrass	yes		
Sporobolus neglectus	Small Dropseed	yes		